Memorandum

To: House Pensions and Benefits Committee

From: Alan D. Conroy, Executive Director

Date: May 8, 2013

Subject: Working After Retirement - UPDATED

School Districts

The working after retirement participants in Kansas school districts in 2011 (latest information available) totaled 2,503 retirees. Active KPERS membership from the school districts totaled 73,809. Using those numbers, KPERS calculated the proportion of working after retirement participants at 3.4 percent of the total active KPERS membership at the school districts. Generally, smaller school districts (as measured by number of active KPERS members) utilized WAR participants at a higher rate than larger districts.

Splitting the school districts into thirds based on number of active KPERS members shows the difference in the utilization of working after retirement participants in 2011. Attachment A is a chart showing the difference in the number of active KPERS members and the percent of working after retirement participants as a proportion of active KPERS members. The chart shows that, when arrayed by number of active members, the top third of districts (i.e., the largest districts) vastly outpace the lower two-thirds of districts in total number of active KPERS members. However, the utilization of working after retirement participants in the bottom third of districts (i.e., the smallest districts) was more than double the utilization in the largest districts (6.4 percent v. 2.9 percent). The middle third of districts (i.e., medium-sized districts) utilized working after retirement participants at a rate about 1.8 times more than the largest districts (5.3 percent v. 2.9 percent).

Utilizing geographic information obtained from the Kansas State Department of Education website, we separated the number of working after retirement participants by county. There was no single geographic region of Kansas that showed a clearly higher school district utilization of working after retirement participants. Attachment B shows a map of Kansas counties colored by the school district working after retirement utilization.

The central office location of the top ten percent of districts utilizing working after retirement participants can be found in Attachment C. All of the districts on the map have utilization rates greater than 10.0 percent.



A table of all school districts and their active KPERS members, working after retirement participants, utilization rate, and central office location sorted by working after retirement utilization can be found in Attachment D.

Attachment E sorts the school districts by district number and distinguishes between retirees returning to work for their former employer or a different employer. However, it does not break out retirees returning under the special working after retirement exemptions for licensed professional school employees.

KPERS cannot evaluate the specific type of positions being filled by working after retirement participants – e.g., biology teachers or special education teachers. While it appears that utilization of working after retirement participants is relatively evenly spread around the state, it could also be true that counties in the less populated, western Kansas counties are hiring harder to fill positions out of a lack of qualified teachers in that area. KPERS does not track member information to that level of detail.

Other Employers

The school districts in Kansas employed approximately 63 percent of the working after retirement participants in 2011. The remaining 37 percent or 1,462 working after retirement participants were employed by 320 employers. The participants were employed by

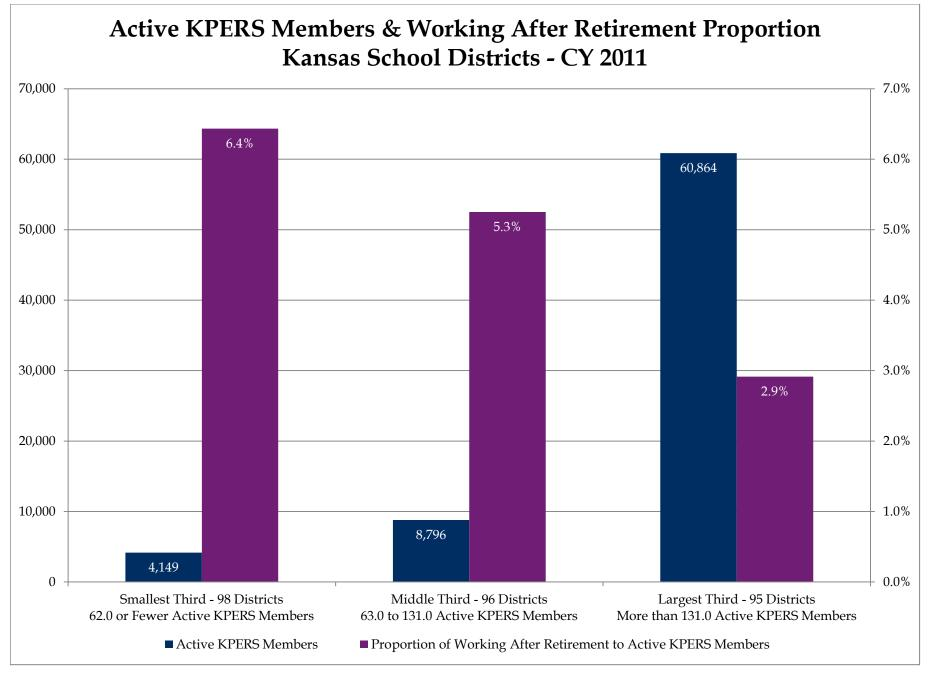
- 61 state agencies (counted as a single employer);
- 273 local units of government; and
- 46 non-K-12 school group employers, mostly community and technical colleges, and education co-operatives.

Overall, 64.1 percent of working after retirement participants not employed by school districts were rehired by the same employer the participant worked for prior to retirement, 34.7 percent worked for a different employer, and the remaining 1.2 percent were licensed state nurses. The licensed state nurses who retire and subsequently return to work for certain state institutions are exempt from the working after retirement statutes, similar to the exemptions made for licensed teachers returning to work after retirement.

Working after retirement participants in the State group were most likely to work for the same employer, likely due to the fact that all state agencies are counted as a single employer. Attachment F shows the employers who employed working after retirement participants in 2011, organized by membership group and then alphabetically by agency name.

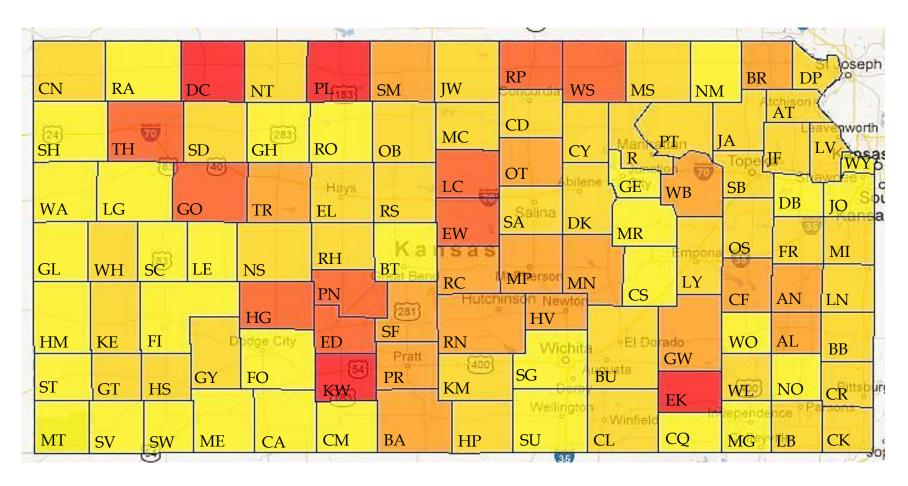
I hope this information is helpful, please feel free to contact me with any additional questions regarding working after retirement.

Attachments





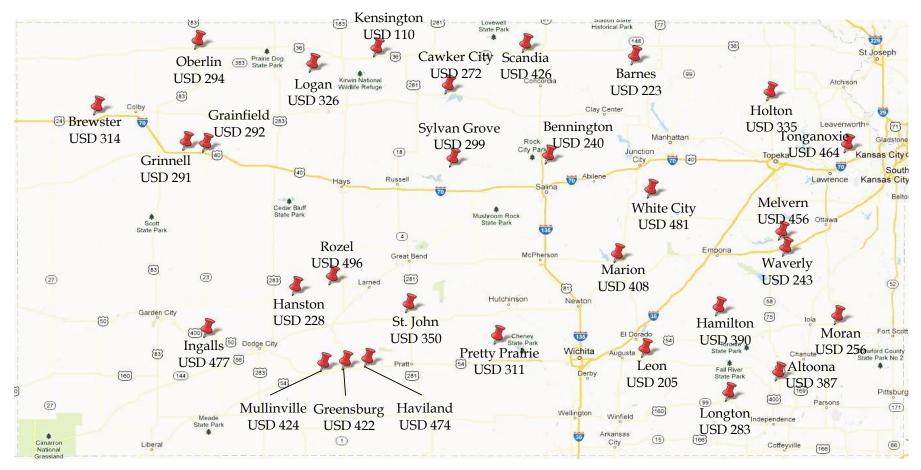
Working After Retirement Participants as a Percentage of Active KPERS Members 2011 School Districts by County



3.0% or Less 3.01% to 6.0% 6.01% to 9.0% 9.01% to 12.0 % More than 12.0 %



School Districts with the Highest Working After Retirement Utilization 2011 by City of School District Central Office





			Active KPERS	Working After Retirment	Proportion of Working After Retirement to
Active USDs	County	City	Members	Participants	Active KPERS Members
USD 228 Hanston ¹	Hodgeman	Hanston, KS	2.0	2.0	100.0%
USD 283 Elk Valley	Elk	Longton, KS	23.0	13.0	56.5%
USD 314 Brewster	Thomas	Brewster, KS	21.0	7.0	33.3%
USD 424 Mullinville ²	Kiowa	Mullinville, KS	14.0	4.0	28.6%
USD 291 Grinnell	Gove	Grinnell, KS	15.0	4.0	26.7%
USD 390 Hamilton	Greenwood	Hamilton, KS	21.0	5.0	23.8%
USD 243 Lebo-Waverly	Coffey	Waverly, KS	88.0	19.0	21.6%
USD 422 Kiowa County	Kiowa	Greensburg, KS	43.0	9.0	20.9%
USD 272 Waconda	Mitchell	Cawker City, KS	52.0	10.0	19.2%
USD 350 St John-Hudson	Stafford	St. John, KS	52.0	10.0	19.2%
USD 110 Thunder Ridge	Phillips	Kensington, KS	44.0	8.0	18.2%
USD 294 Oberlin	Decatur	Oberlin, KS	63.0	11.0	17.5%
USD 311 Pretty Prairie	Reno	Pretty Prairie, KS	41.0	7.0	17.1%
USD 426 Pike Valley	Republic	Scandia, KS	36.0	6.0	16.7%
USD 223 Barnes	Washington	Barnes, KS	65.0	10.0	15.4%
USD 456 Marais Des Cygnes Valley	Osage	Melvern, KS	40.0	6.0	15.0%
USD 387 Altoona-Midway	Wilson	Altoona, KS	37.0	5.0	13.5%
USD 474 Haviland	Kiowa	Haviland, KS	23.0	3.0	13.0%
USD 464 Tonganoxie	Leavenwort	l Tonganoxie, KS	208.0	27.0	13.0%
USD 299 Sylvan Grove	Lincoln	Sylvan Grove, KS	39.0	5.0	12.8%
USD 256 Marmaton Valley	Allen	Moran, KS	55.0	7.0	12.7%
USD 240 Twin Valley	Ottawa	Bennington, KS	87.0	11.0	12.6%
USD 292 Wheatland	Gove	Grainfield, KS	24.0	3.0	12.5%
USD 477 Ingalls	Gray	Ingalls, KS	40.0	5.0	12.5%
USD 205 Bluestem	Butler	Leon, KS	81.0	10.0	12.3%
USD 326 Logan	Phillips	Logan, KS	34.0	4.0	11.8%
USD 496 Pawnee Heights	Pawnee	Rozel, KS	26.0	3.0	11.5%
USD 408 Marion	Marion	Marion, KS	80.0	9.0	11.3%
USD 481 Rural Vista	Dickinson	White City, KS	63.0	7.0	11.1%
USD 335 North Jackson	Jackson	Holton, KS	54.0	6.0	11.1%
USD 403 Otis-Bison	Rush	Otis, KS	37.0	4.0	10.8%
USD 415 Hiawatha	Brown	Hiawatha, KS	131.0	14.0	10.7%
USD 444 Little River	Rice	Little River, KS	47.0	5.0	10.6%
USD 329 Mill Creek Valley	Wabaunsee	Alma, KS	77.0	8.0	10.4%
USD 347 Kinsley-Offerle	Edwards	Kinsley, KS	68.0	7.0	10.3%
USD 400 Smoky Valley		Lindsborg, KS	136.0	14.0	10.3%
USD 306 SE of Saline	Saline	Gypsum, KS	88.0	9.0	10.2%
USD 369 Burrton	Harvey	Burrton, KS	49.0	5.0	10.2%
USD 325 Phillipsburg	Phillips	Phillipsburg, KS	80.0	8.0	10.0%
USD 378 Riley Co	Riley	Riley, KS	91.0	9.0	9.9%
USD 495 Fort Larned	Pawnee	Larned, KS	276.0	27.0	9.8%
USD 287 West Franklin	Franklin	Pomona, KS	108.0	10.0	9.3%
USD 448 Inman	McPherson	,	65.0	6.0	9.2%
USD 313 Buhler	Reno	Buhler, KS	316.0	29.0	9.2%
USD 257 Iola	Allen	Iola, KS	229.0	21.0	9.2%
USD 411 Goessel USD 418 McPherson	Marion McPherson	Goessel, KS McPherson, KS	44.0 555.0	4.0 50.0	9.1 % 9.0 %
USD 297 St Francis Schools	Chevenne	St Francis, KS	56.0	5.0	9.0% 8.9%
USD 462 Central	Cowley	Burden, KS	56.0	5.0	8.9%
	,				
USD 255 South Barber County	Barber	Kiowa, KS	45.0	4.0	8.9%

 $^{^{\}mathrm{1}}$ USD 228 Hanston disorganized after 2011 and transferred its territory to USD 227 Jetmore



 $^{^{2}}$ USD 424 Mullinville disorganized after 2011 and transferred it's territory to USD 422 Kiowa County

			Active KPERS	Working After Retirment	Proportion of Working After Retirement to
Active USDs	County	City	Members	Participants	Active KPERS Members
USD 327 Ellsworth	Ellsworth	Ellsworth, KS	90.0	8.0	8.9%
USD 377 Atchison Co Community	Atchison	Effingham, KS	102.0	9.0	8.8%
USD 237 Smith Center	Smith	Smith Center, KS	69.0	6.0	8.7%
USD 405 Lyons	Rice	Lyons, KS	235.0	20.0	8.5%
USD 112 Central Plains	Ellsworth	Lorraine, KS	119.0	12.0	8.4%
USD 367 Osawatomie	Miami	Osawatomie, KS	157.0	13.0	8.3%
USD 246 Arma	Crawford	Arma, KS	85.0	7.0	8.2%
USD 108 Washington County		Washington, KS	61.0	5.0	8.2%
USD 504 Oswego	Labette	Oswego, KS	74.0	6.0	8.1%
USD 315 Colby	Thomas	Colby, KS	139.0	11.0	7.9%
USD 109 Republic County	Republic	Belleville, KS	76.0	6.0	7.9%
USD 365 Garnett	Anderson	Garnett, KS	140.0	11.0	7.9%
USD 227 Jetmore	Hodgeman	Jetmore, KS	51.0	4.0	7.8%
USD 374 Sublette	Haskell	Sublette, KS	90.0	7.0	7.8%
USD 373 Newton	Harvey	Newton, KS	656.0	51.0	7.8%
USD 463 Udall	Cowley	Udall, KS	52.0	4.0	7.7%
USD 298 Lincoln	Lincoln	Lincoln, KS	65.0	5.0	7.7%
USD 252 Southern Lyon County	Lyon	Hartford, KS	78.0	6.0	7.7%
USD 251 North Lyon	Lyon	Americus, KS	80.0	6.0	7.5%
USD 503 Parsons	Labette	Parsons, KS	174.0	13.0	7.5%
USD 215 Lakin	Kearny	Lakin, KS	94.0	7.0	7.4%
USD 439 Sedgwick Public Schools	Harvey	Sedgwick, KS	68.0	5.0	7.4%
USD 346 Jayhawk	Linn	Mound City, KS	68.0	5.0	7.4%
USD 432 Victoria	Ellis	Victoria, KS	41.0	3.0	7.3%
USD 465 Winfield	Cowley	Winfield, KS	580.0	42.0	7.2%
USD 382 Pratt	Pratt	Pratt, KS	139.0	10.0	7.2%
USD 203 Piper		Kansas City, KS	169.0	12.0	7.1%
USD 330 Mission Valley		Eskridge, KS	113.0	8.0	7.1%
USD 438 Skyline	Pratt	Pratt, KS	57.0	4.0	7.0%
USD 208 Trego County	Trego	WaKeeney, KS	86.0	6.0	7.0%
USD 254 Barber County North	Barber	Medicine Lodge, K	72.0	5.0	6.9%
USD 339 Jefferson County North	Jefferson	Winchester, KS	72.0	5.0	6.9%
USD 341 Oskaloosa	Jefferson	Oskaloosa, KS	87.0	6.0	6.9%
USD 267 Renwick	Sedgwick	Andale, KS	249.0	17.0	6.8%
USD 454 Burlingame Public Schools	Osage	Burlingame, KS	44.0	3.0	6.8%
USD 509 South Haven	Sumner	South Haven, KS	44.0	3.0	6.8%
USD 484 Fredonia	Wilson	Fredonia, KS	104.0	7.0	6.7%
USD 303 Ness City	Ness	Ness City, KS	45.0	3.0	6.7%
USD 401 Chase	Rice	Chase, KS	30.0	2.0	6.7%
USD 282 West Elk	Elk	Howard, KS	121.0	8.0	6.6%
USD 250 Pittsburg	Crawford	Pittsburg, KS	382.0	25.0	6.5%
USD 331 Kingman-Norwich	Kingman	Kingman, KS	141.0	9.0	6.4%
USD 508 Baxter Springs	Cherokee	Baxter Springs, KS	128.0	8.0	6.3%
USD 429 Troy	Doniphan	Troy, KS	48.0	3.0	6.3%
USD 322 Onaga-Havensville-Wheato			48.0	3.0	6.3%
USD 375 Circle	Butler	Towanda, KS	275.0	17.0	6.2%
USD 111 Doniphan West	Doniphan	Highland, KS	81.0	5.0	6.2%
USD 336 Holton	Jackson	Holton, KS	281.0	17.0	6.0%
USD 308 Hutchinson	Reno	Hutchinson, KS	851.0	51.0	6.0%
USD 447 Cherryvale	Montgomer	Cherryvale, KS	117.0	7.0	6.0%

5/8/2013 2 of 6

			Active KPERS	Working After Retirment	Proportion of Working After Retirement to
Active USDs	County	City	Members	Participants	Active KPERS Members
USD 419 Canton-Galva	McPherson		69.0	4.0	5.8%
USD 269 Palco	Rooks	Palco, KS	35.0	2.0	5.7%
USD 360 Caldwell	Sumner	Caldwell, KS	35.0	2.0	5.7%
USD 261 Haysville	Sedgwick	Haysville, KS	788.0	45.0	5.7%
USD 333 Concordia	Cloud	Concordia, KS	300.0	17.0	5.7%
USD 224 Clifton-Clyde	Washington		53.0	3.0	5.7%
USD 204 Bonner Springs		Bonner Springs, K	307.0	17.0	5.5%
USD 492 Flinthills	Butler	Rosalia, KS	37.0	2.0	5.4%
USD 502 Lewis	Edwards	Lewis, KS	19.0	1.0	5.3%
USD 380 Vermillion	Marshall	Vermillion, KS	95.0	5.0	5.3%
USD 379 Clay Center	Clay	Clay Center, KS	324.0	17.0	5.2%
USD 356 Conway Springs	Sumner	Conway Springs, I	77.0	4.0	5.2%
USD 396 Douglass Public Schools	Butler	Douglass, KS	116.0	6.0	5.2%
USD 239 North Ottawa County	Ottawa	Minneapolis, KS	98.0	5.0	5.1%
USD 423 Moundridge	McPherson	Moundridge, KS	59.0	3.0	5.1%
USD 467 Wichita County Schools	Wichita	Leoti, KS	79.0	4.0	5.1%
USD 393 Solomon	Dickinson	Solomon, KS	60.0	3.0	5.0%
USD 323 Rock Creek		Westmoreland, KS	121.0	6.0	5.0%
USD 398 Peabody-Burns	Marion	Peabody, KS	61.0	3.0	4.9%
USD 249 Frontenac	Crawford	Frontenac, KS	102.0	5.0	4.9%
USD 407 Russell County	Russell	Russell, KS	165.0	8.0	4.8%
USD 493 Columbus	Cherokee	Columbus, KS	149.0	7.0	4.7%
USD 263 Mulvane	Sedgwick	Mulvane, KS	305.0	14.0	4.6%
USD 505 Chetopa	Labette	Chetopa, KS	88.0	4.0	4.5%
USD 316 Golden Plains	Thomas	Selden, KS	44.0	2.0	4.5%
USD 460 Hesston	Harvey	Hesston, KS	112.0	5.0	4.5%
USD 386 Madison-Virgil		Madison, KS	45.0	2.0	4.4%
USD 364 Marysville	Marshall	Marysville, KS	180.0	8.0	4.4%
USD 217 Rolla	Morton	Rolla, KS	45.0	2.0	4.4%
USD 248 Girard	Crawford	Girard, KS	113.0	5.0	4.4%
USD 307 Ell-Saline	Saline	Brookville, KS	68.0	3.0	4.4%
USD 416 Louisburg	Miami	Louisburg, KS	182.0	8.0	4.4%
USD 320 Wamego	Pottawatom	Wamego, KS	345.0	15.0	4.3%
USD 473 Chapman	Dickinson	Chapman, KS	162.0	7.0	4.3%
USD 363 Holcomb	Finney	Holcomb, KS	118.0	5.0	4.2%
USD 345 Seaman	Shawnee	Topeka, KS	595.0	25.0	4.2%
USD 285 Cedar Vale	Chautauqua	Cedar Vale, KS	24.0	1.0	4.2%
USD 476 Copeland	Gray	Copeland, KS	24.0	1.0	4.2%
USD 410 Durham Hillsboro Lehigh	Marion	Hillsboro, KS	96.0	4.0	4.2%
USD 262 Valley Center	Sedgwick	Valley Center, KS	288.0	12.0	4.2%
USD 214 Ulysses	Grant	Ulysses, KS	245.0	10.0	4.1%
USD 368 Paola	Miami	Paola, KS	591.0	24.0	4.1%
USD 450 Shawnee Heights	Shawnee	Tecumseh, KS	524.0	21.0	4.0%
USD 490 El Dorado	Butler	El Dorado, KS	877.0	35.0	4.0%
USD 234 Fort Scott	Bourbon	Fort Scott, KS	328.0	13.0	4.0%
USD 114 Riverside	Doniphan	Elwood, KS	102.0	4.0	3.9%
USD 264 Clearwater	Sedgwick	Clearwater, KS	154.0	6.0	3.9%
USD 389 Eureka	Greenwood		129.0	5.0	3.9%
USD 402 Augusta	Butler	Augusta, KS	260.0	10.0	3.8%
USD 392 Osborne County	Osborne	Osborne, KS	52.0	2.0	3.8%
USD 351 Macksville	Stafford	Macksville, KS	52.0	2.0	3.8%
USD 348 Baldwin City	Douglas	Baldwin City, KS	183.0	7.0	3.8%
USD 309 Nickerson	Reno	Hutchinson, KS	183.0	7.0	3.8%
USD 343 Perry	Jefferson	Perry, KS	131.0	5.0	3.8%
USD 211 Norton	Norton	Norton, KS	105.0	4.0	3.8%
USD 362 Prairie View	Linn	LaCygne, KS	158.0	6.0	3.8%
USD 312 Haven	Reno	Haven, KS	161.0	6.0	3.7%
USD 511 Attica	Harper	Attica, KS	27.0	1.0	3.7%
USD 404 Riverton	Cherokee	Riverton, KS	110.0	4.0	3.6%
USD 288 Central Heights	Franklin	Richmond, KS	83.0	3.0	3.6%

5/8/2013 3 of 6

			Active KPERS	Working After Retirment	Proportion of Working After Retirement to
Active USDs	County	City	Members	Participants	Active KPERS Members
USD 442 Nemaha Valley ³	Nemaha	Seneca, KS	112.0	4.0	3.6%
USD 245 Leroy-Gridley	Coffey	LeRoy, KS	57.0	2.0	3.5%
USD 483 Kismet-Plains	Seward	Plains, KS	114.0	4.0	3.5%
USD 290 Ottawa	Franklin	Ottawa, KS	374.0	13.0	3.5%
USD 361 Anthony-Harper	Harper	Anthony, KS	144.0	5.0	3.5%
USD 289 Wellsville	Franklin	Wellsville, KS	116.0	4.0	3.4%
USD 293 Quinter	Gove	Quinter, KS	59.0	2.0	3.4%
USD 458 Basehor-Linwood		Basehor, KS	207.0	7.0	3.4%
USD 409 Atchison Public Schools	Atchison	Atchison, KS	297.0	10.0	3.4%
USD 471 Dexter	Cowley	Dexter, KS	30.0	1.0	3.3%
USD 420 Osage City	Osage	Osage City, KS	90.0	3.0	3.3%
USD 385 Andover	Butler	Andover, KS	543.0	18.0	3.3%
USD 489 Hays	Ellis	Hays, KS	604.0	20.0	3.3%
USD 268 Cheney	Sedgwick	Cheney, KS	121.0	4.0	3.3%
USD 388 Ellis	Ellis	Ellis, KS	61.0	2.0	3.3%
USD 507 Satanta	Haskell	Satanta, KS	61.0	2.0	3.3%
USD 338 Valley Falls	Jefferson	Valley Falls, KS	62.0	2.0	3.2%
USD 107 Rock Hills	Jewell	Mankato, KS	62.0	2.0	3.2%
USD 421 Lyndon	Osage	Lyndon, KS	62.0	2.0	3.2%
USD 412 Hoxie Community Schools	Sheridan	Hoxie, KS	62.0	2.0	3.2%
USD 501 Topeka Public Schools	Shawnee	Topeka, KS	2,364.0	76.0	3.2%
USD 451 Baileyville-St Benedict ³	Nemaha	Baileyville, KS	32.0	1.0	3.1%
USD 265 Goddard	Sedgwick	Goddard, KS	643.0	20.0	3.1%
USD 437 Auburn-Washburn	Shawnee	Topeka, KS	938.0	28.0	3.0%
USD 253 Emporia	Lyon	Emporia, KS	905.0	27.0	3.0%
USD 210 Hugoton	Stevens	Hugoton, KS	168.0	5.0	3.0%
USD 498 Valley Heights	Marshall	Waterville, KS	68.0	2.0	2.9%
USD 431 Hoisington	Barton	Hoisington, KS	103.0	3.0	2.9% 2.9%
USD 453 Leavenworth USD 353 Wellington	Sumner	Leavenworth, KS Wellington, KS	965.0 311.0	28.0 9.0	2.9%
USD 260 Derby	Sedgwick	Derby, KS	1,010.0	29.0 35.0	2.9% 2.9%
USD 383 Manhattan USD 440 Halstead	Riley Harvey	Manhattan, KS Halstead, KS	1,224.0 105.0	3.0	2.9%
USD 342 McLouth	Jefferson	McLouth, KS	70.0	2.0	2.9%
USD 106 Western Plains	Ness	Ransom, KS	35.0	1.0	2.9%
USD 506 Labette County	Labette	Altamont, KS	214.0	6.0	2.8%
USD 207 Fort Leavenworth		Fort Leavenworth,	251.0	7.0	2.8%
USD 241 Wallace County Schools	Wallace	Sharon Springs, KS	36.0	1.0	2.8%
USD 284 Chase County	Chase	Cottonwood Falls,	73.0	2.0	2.7%
USD 305 Salina	Saline	Salina, KS	1,590.0	43.0	2.7%
USD 434 Santa Fe Trail	Osage	Carbondale, KS	149.0	4.0	2.7%
USD 247 Cherokee	Crawford	Cherokee, KS	113.0	3.0	2.7%
USD 332 Cunningham	Kingman	Cunningham, KS	38.0	1.0	2.6%
USD 436 Caney Valley	Montgomery		115.0	3.0	2.6%
USD 452 Stanton Co	Stanton	Johnson, KS	77.0	2.0	2.6%
USD 428 Great Bend	Barton	Great Bend, KS	583.0	15.0	2.6%
USD 235 Uniontown	Bourbon	Uniontown, KS	78.0	2.0	2.6%
USD 459 Bucklin	Ford	Bucklin, KS	39.0	1.0	2.6%
USD 417 Council Grove	Morris	Council Grove, KS	118.0	3.0	2.5%
USD 258 Humboldt	Allen	Humboldt, KS	79.0	2.0	2.5%
USD 244 Burlington	Coffey	Burlington, KS	200.0	5.0	2.5%
USD 413 Chanute	Neosho	Chanute, KS	241.0	6.0	2.5%
USD 371 Montezuma	Gray	Montezuma, KS	41.0	1.0	2.4%
USD 101 Erie-St Paul	Neosho	Erie, KS	82.0	2.0	2.4%
USD 212 Northern Valley	Norton	Almena, KS	41.0	1.0 21.0	2.4%
USD 232 De Soto	Johnson Mitchell	De Soto, KS	867.0 250.0		2.4%
USD 273 Beloit USD 482 Dighton	Lane	Beloit, KS Dighton, KS	250.0 42.0	6.0 1.0	2.4% 2.4%
USD 397 Centre	Marion	Lost Springs, KS	42.0 42.0	1.0	2.4%
	Dickinson		85.0	2.0	2.4%
USD 487 Herington	DICKIIISUII	Herington, KS	65.0	2.0	2.4 /0

 $^{^3}$ USD 442 Nemaha Valley and USD 451 Baileyville-St Benedict consolidated to form USD 115 Nemaha Central after 2011

5/8/2013 4 of 6

			Active KPERS	Working After Retirment	Proportion of Working After Retirement to
Active USDs	County	City	Members	Participants	Active KPERS Members
USD 321 Kaw Valley		St. Marys, KS	213.0	5.0	2.3%
USD 206 Remington-Whitewater	Butler	Whitewater, KS	86.0	2.0	2.3%
USD 271 Stockton	Rooks	Stockton, KS	43.0	1.0	2.3%
USD 300 Commanche County	Comanche	Coldwater, KS	46.0	1.0	2.2%
USD 229 Blue Valley	Johnson	Overland Park, KS	3,000.0	64.0	2.1%
USD 381 Spearville-Windthors	Ford	Spearville, KS	47.0	1.0	2.1%
USD 349 Stafford	Stafford	Stafford, KS	48.0	1.0	2.1%
USD 497 Lawrence	Douglas	Lawrence, KS	1,635.0	34.0	2.1%
USD 491 Eudora	Douglas	Eudora, KS	194.0	4.0	2.1%
USD 394 Rose Hill	Butler	Rose Hill, KS	198.0	4.0	2.0%
USD 435 Abilene	Dickinson	Abilene, KS	200.0	4.0	2.0%
USD 446 Independence		y Independence, KS	254.0	5.0	2.0%
USD 266 Maize	Sedgwick	Maize, KS	713.0	14.0	2.0%
USD 202 Turner		Kansas City, KS	623.0	12.0	1.9%
USD 281 Hill City	Graham	Hill City, KS	53.0	1.0	1.9%
USD 344 Pleasanton	Linn	Pleasanton, KS	53.0	1.0	1.9%
USD 352 Goodland	Sherman	Goodland, KS	170.0	3.0	1.8%
USD 216 Deerfield	Kearny	Deerfield, KS	58.0	1.0	1.7%
USD 233 Olathe	Johnson	Olathe, KS	4,121.0	71.0	1.7%
USD 512 Shawnee Mission	Johnson	Shawnee Mission,	3,763.0	63.0	1.7%
USD 457 Garden City	Finney	Garden City, KS	1,255.0	21.0	1.7%
USD 286 Chautauqua County	Chautauqua		62.0	1.0	1.6%
USD 372 Silver Lake	Shawnee	Silver Lake, KS	124.0	2.0	1.6%
USD 270 Plainville	Rooks	Plainville, KS	63.0	1.0	1.6%
USD 105 Rawlins County	Rawlins	Atwood, KS	64.0	1.0	1.6%
USD 466 Scott Co	Scott	Scott City, KS	136.0	2.0	1.5%
USD 469 Lansing	Leavenwort	d Lansing, KS	210.0	3.0	1.4%
USD 475 Geary Co	Geary	Junction City, KS	1,341.0	19.0	1.4%
USD 259 Wichita	Sedgwick	Wichita, KS	6,778.0	96.0	1.4%
USD 500 Kansas City	Wyandotte	Kansas City, KS	3,164.0	42.0	1.3%
USD 445 Coffeyville		y Coffeyville, KS	232.0	3.0	1.3%
USD 231 Gardner	Johnson	Gardner, KS	788.0	10.0	1.3%
USD 230 Spring Hill	Johnson	Spring Hill, KS	324.0	4.0	1.2%
USD 102 Cimarron-Ensign	Gray	Cimarron, KS	98.0	1.0	1.0%
USD 113 Prairie Hills	Nemaha	Sabetha, KS	201.0	2.0	1.0%
USD 218 Elkhart	Morton	Elkhart, KS	102.0	1.0	1.0%
USD 443 Dodge City	Ford	Dodge City, KS	921.0	9.0	1.0%
USD 449 Easton	Leavenwort	l Easton, KS	103.0	1.0	1.0%
USD 430 South Brown County	Brown	Horton, KS	108.0	1.0	0.9%
USD 357 Belle Plaine	Sumner	Belle Plaine, KS	109.0	1.0	0.9%
USD 340 Jefferson West	Jefferson	Meriden, KS	110.0	1.0	0.9%
USD 461 Neodesha	Wilson	Neodesha, KS	111.0	1.0	0.9%
USD 499 Galena	Cherokee	Galena, KS	113.0	1.0	0.9%
USD 470 Arkansas City	Cowley	Arkansas City, KS	447.0	3.0	0.7%
USD 337 Royal Valley	Jackson	Mayetta, KS	149.0	1.0	0.7%
USD 480 Liberal	Seward	Liberal, KS	750.0	1.0	0.1%
USD 479 Crest	Anderson	Colony, KS	38.0	-	0.0%
USD 355 Ellinwood	Barton	Ellinwood, KS	70.0	-	0.0%
USD 103 Cheylin	Cheyenne	Bird City, KS	33.0	-	0.0%
USD 219 Minneola	Clark	Minneola, KS	39.0	-	0.0%
USD 220 Ashland	Clark	Ashland, KS	41.0	-	0.0%
USD 334 Southern Cloud County	Cloud	Miltonvale, KS	54.0	-	0.0%
USD 200 Greeley Co	Greeley	Tribune, KS	41.0	-	0.0%
USD 494 Syracuse	Hamilton	Syracuse, KS	78.0	-	0.0%
USD 468 Healy	Lane	Healy, KS	24.0	-	0.0%
USD 274 Oakley	Logan	Oakley, KS	63.0	-	0.0%
USD 275 Triplains	Logan	Winona, KS	21.0	-	0.0%
USD 225 Fowler	Meade	Fowler, KS	30.0	-	0.0%
USD 226 Meade	Meade	Meade, KS	71.0	-	0.0%
USD 303 Recreation Commission	Ness	Ness City, KS	1.0	-	0.0%

5/8/2013 5 of 6

			Active KPERS	Working After Retirment	Proportion of Working After Retirement to
Active USDs	County	City	Members	Participants	Active KPERS Members
USD 310 Fairfield	Reno	Langdon, KS	68.0	-	0.0%
USD 376 Sterling	Rice	Sterling, KS	79.0	-	0.0%
USD 384 Blue Valley	Riley	Randolph, KS	43.0	-	0.0%
USD 395 LaCrosse	Rush	La Crosse, KS	47.0	-	0.0%
USD 399 Paradise	Russell	Natoma, KS	39.0	-	0.0%
USD 350 Recreation Commission	Stafford	St. John, KS	1.0	-	0.0%
USD 209 Moscow	Stevens	Moscow, KS	47.0	-	0.0%
USD 353 Recreation Comm	Sumner	Wellington, KS	5.0	-	0.0%
USD 358 Oxford	Sumner	Oxford, KS	56.0	-	0.0%
USD 359 Argonia Public Schools	Sumner	Argonia, KS	35.0	-	0.0%
USD 208 Recreation Commission	Trego	WaKeeney, KS	2.0	_	0.0%
USD 242 Weskan	Wallace	Weskan, KS	26.0	-	0.0%
USD 366 Woodson	Woodson	Yates Center, KS	71.0	-	0.0%
GRAND	ГОТАL		73,818.0	2,503.0	3.4%

5/8/2013 6 of 6

UPDATED

Section Company Comp	Active USDs	County	City	Active KPERS Members	Working After Retirement for Same Employer	Working After + Retirement for = Different Employer	Working After Retirement Participants	Proportion of Working After Retirement to Active KPERS Members
Sep 100 Comprend Compress Compress								
Desptin Cheyenne Brid City, KS 33.0 -								
ISD 10 Rawline County Rawlins Atwood, KS 64.0 1.0	· ·	-			-			
ISBN 1000 Western Plains					1.0			
SSD 10 Rock Hills					1.0			
ISD 108 Washington County					-			
SP 109 Republic County Republic Relevalle, RS 760 2.0 4.0 6.0 7.9% 1820 1		,						
Description Phillips Resissignor, SS 440 2.0 6.0 8.0 18.2								
SSD 111 Central Plains		1						
USD 112 Central Plains								
SD 113 Prairie Hills	USD 111 Doniphan West	Doniphan	Highland, KS	81.0	-	5.0	5.0	6.2%
USD 101 Kiverside					-			
USD 200 Greeley Co Greeley Tribune, KS 41.0 - - - 0.0% 1.00 1.9% USD 200 Fiper Wyandotte Kanasa City, KS 623.0 6.0 6.0 1.20 7.1% USD 204 Fiper Wyandotte Kanasa City, KS 169.0 7.0 5.0 1.20 7.1% USD 204 Romer Springs Wyandotte Ransas City, KS 169.0 7.0 5.0 1.20 7.1% USD 204 Romer Springs Wyandotte Butler Leon, KS 81.0 6.0 4.0 1.00 1.23% USD 206 Remington-Whitewater Butler Whitewater, KS 86.0 2.0 - 2.0 2.3% USD 206 Remington-Whitewater Everworth For Leavemorth, K 251.0 5.0 2.0 7.0 2.2% USD 208 Recreation Commission Trego WaKeeney, KS 86.0 5.0 1.0 6.0 7.0% USD 208 Tego County Trego WaKeeney, KS 86.0 5.0 1.0 6.0 7.0% USD 208 Tego County Trego WaKeeney, KS 86.0 5.0 1.0 6.0 7.0% USD 209 Moscow Stevers Hugoton, KS 47.0 - - - - - 0.0% USD 209 Moscow Stevers Hugoton, KS 168.0 3.0 2.0 2.0 4.0 3.8% USD 212 Northern Valley Norton Almena, KS 41.0 - 1.0 1.0 2.4% USD 214 Utyses Crant Utyses, KS 245.0 7.0 3.0 10.0 4.1% USD 215 Lakin Karay Lakin, KS 94.0 7.0 - 1.0 1.0 1.0% USD 217 Rolla Morton Rolla, KS 58.0 1.0 - 1.0 1.0 1.0% USD 217 Rolla Morton Rolla, KS 54.0 2.0 - - 1.0 1.0 1.0% USD 217 Rolla Morton Rolla, KS 54.0 2.0 - - - 1.0 1.0 1.0% USD 217 Rolla Morton Rolla, KS 54.0 2.0 - - - 1.0 1.0 1.0% USD 217 Rolla Morton Rolla, KS 54.0 2.0 - - - 1.0 1.0 1.0% USD 217 Rolla Morton Rolla, KS 34.0 - - - - 1.0 1.0% 1.0% USD 217 Rolla Morton Rolla, KS 34.0 - - - - - 1.0 1.0% 1.0% USD 217 Rolla Morton Rolla, KS 34.0 - - - - - 1.0 1.0% 1.0% USD 218 Rollade Morton Rolla, KS 34.0 - - - - - - 1.0 1.0% 1.0% USD 218 Rollade Morton Rolla, KS 34.0 - - - - - - - - 1.0		Nemaha			-			
USD 2021 Turner	USD 114 Riverside	Doniphan	Elwood, KS	102.0	1.0	3.0	4.0	3.9%
USD 203 Fiper Wy-andotte Kansas Cify, KS 169.0 7.0 5.0 12.0 7.1	USD 200 Greeley Co	Greeley	Tribune, KS		-	-		
USD 204 Bonner Springs Wyandotte Bonner Springs, KS 307.0 9.0 8.0 17.0 17.5 15.5	USD 202 Turner	Wyandotte	Kansas City, KS	623.0	6.0	6.0	12.0	1.9%
SSD 205 Bluestern	USD 203 Piper	Wyandotte	Kansas City, KS	169.0	7.0	5.0	12.0	7.1%
USD 206 Remington-Whitewater Butler Whitewater, KS Se.0	USD 204 Bonner Springs	Wyandotte	Bonner Springs, KS	307.0	9.0	8.0	17.0	5.5%
USD 207 Fort Levenworth Leavenworth Fort Leavenworth, R 251.0 5.0 2.0 7.0 2.8% USD 208 Recreation Commission Trego WaKeeney, KS 2.0 - - - - 0.0% USD 208 Trego County Trego WaKeeney, KS 86.0 5.0 1.0 6.0 7.0% USD 210 Hugoton Stevens Hugoton, KS 168.0 3.0 2.0 5.0 3.0% USD 211 Northen Norton Norton Norton Almena, KS 41.0 - 1.0 1.0 2.4% USD 212 Northern Valley Norton Almena, KS 41.0 - 1.0 1.0 2.4% USD 214 Ulysses Grant Ulysses, KS 245.0 7.0 3.0 10.0 4.1% USD 215 Lakin Kearmy Leerfield, KS \$9.0 1.0 - 7.0 7.4 USD 217 Kelta Keeneny Deerfield, KS \$9.0 1.0 - 1.0 1.7% USD 229 Minand <t< td=""><td>USD 205 Bluestem</td><td>Butler</td><td>Leon, KS</td><td>81.0</td><td>6.0</td><td>4.0</td><td>10.0</td><td>12.3%</td></t<>	USD 205 Bluestem	Butler	Leon, KS	81.0	6.0	4.0	10.0	12.3%
USD 208 Recreation Commission Trego WaKeeney, KS 2.0	USD 206 Remington-Whitewater	Butler	Whitewater, KS	86.0	2.0	-	2.0	2.3%
USD 208 Trego County Trego WaKeeney, KS 86.0 5.0 1.0 6.0 7.0%	USD 207 Fort Leavenworth	Leavenworth	Fort Leavenworth, K	251.0	5.0	2.0	7.0	2.8%
USD 209 Moscow Trego WaKeeney, KS 86.0 5.0 1.0 6.0 7.0% USD 209 Moscow Stevens Moscow, KS 47.0 - - - - 0.0% USD 219 Moscow Stevens Hugoton, KS 168.0 3.0 2.0 2.0 3.0 3.0% USD 211 Norton Norton Norton Norton Norton, KS 105.0 2.0 2.0 2.0 4.0 3.8% USD 211 Northern Valley Norton Almena, KS 41.0 - 1.0 1.10 2.4% USD 214 Ulysses Grant Ulysses, KS 245.0 7.0 3.0 10.0 41.5% USD 215 Lakin Kearny Lakin, KS 94.0 7.0 - 7.0 7.4 USD 216 Deerfield Kearny Deerfield, KS 58.0 1.0 - 1.0 1.7 USD 217 Rolla Morton Rolla, KS 45.0 2.0 - 2.0 4.4 USD 218 Elkhart Morton Rolla, KS 39.0 - - 1.0 1.0% USD 219 Minneola Clark Minneola, KS 39.0 - - - 0.0% USD 229 Ashiand Clark Ashland, KS 41.0 - - 1.0 1.0% USD 229 Ashiand Clark Ashland, KS 41.0 - - - 0.0% USD 229 Barnes Washington Barnes, KS 65.0 10.0 - 10.0 15.4% USD 229 Fowler Meade Fowler, KS 30.0 - - - 0.0% USD 225 Fowler Heade Meade Meade, KS 71.0 - - - 0.0% USD 225 Hanston' Hodgeman Jetmore, KS 51.0 1.0 3.0 4.0 7.8% USD 229 Ingring Hill Johnson Gardner, KS 88.0 3.0 7.0 14.0 21.0 21.0 21.0 21.0 22.0 22.0 22.0 22.0 23.0	USD 208 Recreation Commission	Trego	WaKeeney, KS	2.0	-	-	_	0.0%
USD 210 Mugoton Stevens Moscow, KS 47.0 - - - 0.0% USD 210 Hugoton Stevens Hugoton, KS 168.0 3.0 2.0 2.0 4.0 3.3% USD 212 Norton Norton Norton Norton, KS 105.0 2.0 2.0 4.0 3.3% USD 212 Northern Valley Norton Almena, KS 41.0 - 1.0 1.0 2.4% USD 212 Northern Valley Norton Almena, KS 41.0 - 1.0 1.0 1.0 2.4% USD 214 Lakin Kearny Lakin, KS 94.0 7.0 - 7.0 7.0 7.4% USD 215 Lakin Kearny Lakin, KS 94.0 7.0 - 1.0 1.0 1.7% USD 215 Decerfield Kearny Deerfield, KS 58.0 1.0 - 1.0 1.0 1.7% USD 217 Rolla Morton Rolla, KS 45.0 2.0 - 2.0 4.4% USD 218 Elkhart Morton Elkhart, KS 102.0 1.0 - 1.0 1.0% USD 219 Minneola Clark Minneola, KS 39.0 - - - 0.0% USD 229 Ashland Clark Ashland, KS 41.0 - - 1.0 0.0% USD 228 Ashland Clark Ashland, KS 41.0 - - - 0.0% USD 228 Ashland Clark Ashland, KS 33.0 3.0 - - 0.0 0.0% USD 228 Elkhare Washington Clifton, KS 53.0 3.0 - - - 0.0% USD 228 Flowler Meade Fowler, KS 33.0 3.0 - - - 0.0% USD 229 Flowler Hanston' Hodgeman Jelmore, KS 51.0 1.0 3.0 4.0 7.8% USD 229 Flanston' Hodgeman Jelmore, KS 51.0 1.0 3.0 4.0 7.8% USD 229 Blue Valley Johnson Overland Park, KS 324.0 1.0 3.0 4.0 2.0 10.0 1.3% USD 230 Spring Hill Johnson Gardner, KS 386.0 3.0 7.0 14.0 2.10 2.4% USD 230 Spring Hill Johnson Oserland Park, KS 328.0 6.0 7.0 14.0 2.10 2.4% USD 239 Florith Hodgeman Hanston, KS 4.12.0 40.0 31.0 7.0 1.0 1.7% USD 234 Fort Scott Bourbon Fort Scott, KS 328.0 6.0 7.0 14.0 2.10 2.4% USD 239 North Ottwa Bourbon Fort Scott, KS 328.0 6.0 7.0 1.0 5.0 5.0 USD 239 North Ottwa County Ottwa Minneapolis, KS 98.0 4.0 7.0 11.0 11.0 12.6% USD 239 North Ottwa County Ottwa Minneapolis, KS 98.0 4.					5.0	1.0	6.0	7.0%
USD 210 Hugoton Stevens Hugoton, KS 168.0 3.0 2.0 5.0 3.0% USD 211 Norton Norton, KS 105.0 2.0 2.0 4.0 3.8% USD 212 Northern Valley Norton Almena, KS 41.0 - 1.0 1.0 2.4% USD 212 Northern Valley Norton Almena, KS 41.0 - 1.0 1.0 2.4% USD 214 Ulysses Grant Ulysses, KS 245.0 7.0 3.0 10.0 41% USD 215 Lakin Kearny Lakin, KS 94.0 7.0 - 7.0 7.0 7.4% USD 215 Lakin Kearny Deerfield, KS 58.0 1.0 - 1.0 1.7% USD 217 Rolla Morton Rolla, KS 45.0 2.0 - 2.0 4.4% USD 218 Elkhart Morton Rolla, KS 39.0 - 1.0 1.0% USD 219 Minneola Clark Minneola, KS 39.0 - - 1.0 1.0% USD 229 Barnes Washington Barnes, KS 65.0 10.0 - 11.0 1.5% USD 223 Barnes Washington Barnes, KS 65.0 10.0 - 10.0 15.4% USD 224 Clifton-Clyde Washington Clifton, KS 53.0 3.0 - 10.0 15.4% USD 225 Meade Meade Fowler, KS 30.0 - - - 0.0% USD 225 Hanston Hodgeman Hanston, KS 2.0 2.0 - 2.0 10.0% USD 229 Hanston Hodgeman Hanston, KS 2.0 2.0 - 2.0 10.0% USD 229 Hanston Hodgeman Hanston, KS 2.0 2.0 - 2.0 10.0% USD 229 Blue Valley Johnson Spring Hill, KS 324.0 1.0 3.0 4.0 1.2% USD 230 Gardner Johnson Gardner, KS 88.0 3.0 7.0 14.0 2.1% USD 231 Gardner Johnson Gardner, KS 88.0 3.0 7.0 14.0 2.1% USD 231 Gardner Johnson Gardner, KS 88.0 3.0 7.0 14.0 2.1% USD 239 Footo Johnson Gardner, KS 88.0 3.0 7.0 14.0 2.10 2.4% USD 231 Gardner Johnson Gardner, KS 88.0 3.0 7.0 14.0 2.10 2.4% USD 231 Gardner Johnson Gardner, KS 88.0 3.0 7.0 14.0 2.10 2.4% USD 239 Olathe Johnson Gardner, KS 88.0 3.0 7.0 14.0 2.10 2.4% USD 239 Olathe Johnson Gardner, KS 88.0 6.0 7.0 14.0 2.10 2.4% USD 239 North Ottawa Bourbon Fort Scott, KS 328.0 6.0 7.0 14.0 5.0 5.0% 5.0% USD 23	0 1		2.		-	-	-	
USD 211 Northern Valley		Stevens		168.0	3.0	2.0	5.0	3.0%
USD 212 Northern Valley Norton Almena, KS 41.0 - 1.0 1.0 2.4% USD 214 Ulysses Grant Ulysses, KS 245.0 7.0 3.0 10.0 4.1% USD 215 Lakin Kearny Lakin, KS 94.0 7.0 - 7.0 7.4% USD 216 Deerfield Kearny Deerfield, KS 58.0 1.0 - 1.0 1.7% USD 217 Rolla Morton Rolla, KS 45.0 2.0 1.0 - 1.0 1.7% USD 218 Elkhart Morton Elkhart, KS 102.0 1.0 - 1.0 1.0% USD 219 Minneola Clark Minneola, KS 39.0 - - - - 0.0% USD 229 Ashland Clark Mshington Barnes, KS 65.0 10.0 - - - - 0.0% USD 223 Barnes Washington Barnes, KS 65.0 10.0 - - - - - -					2.0	2.0	4.0	
USD 214 Ulysses Grant (Ulysses, KS) 245.0 7.0 3.0 10.0 4.1% USD 215 Lakin Kearny Lakin, KS 94.0 7.0 - 7.0 7.4% USD 216 Deerfield Kearny Deerfield, KS 58.0 1.0 - 1.0 1.7% USD 217 Rolla Morton Rolla, KS 45.0 2.0 - 2.0 4.4% USD 218 Elkhart Morton Elkhart, KS 102.0 1.0 - 1.0 1.0% USD 219 Minneola Clark Minneola, KS 39.0 - - - - 0.0% USD 228 Shaland Clark Ashland, KS 41.0 - - - 0.0% USD 228 Barnes Washington Clifton, KS 53.0 3.0 - - - 0.0% USD 225 Fowler Meade Fowler, KS 30.0 - - - - 0.0% USD 225 Islamstori Hodgeman Jetmore, KS 51.0								
USD 215 Lakin Kearny Lakin, KS 94.0 7.0 - 7.0 7.4% USD 216 Deerfield Kearny Deerfield, KS 58.0 1.0 - 1.0 1.7% USD 217 Rolla Morton Rolla, KS 45.0 2.0 - 2.0 4.4% USD 218 Elkhart Morton Elkhart, KS 10.0 - - 1.0 1.0% USD 219 Minneola Clark Minneola, KS 39.0 - - - - 0.0% USD 223 Barnes Washington Barnes, KS 65.0 10.0 - 10.0 15.4% USD 223 Barnes Washington Barnes, KS 65.0 10.0 - 10.0 15.4% USD 225 Fowler Meade Fowler, KS 30.0 - - - - 0.0% USD 225 Fowler Meade Meade, KS 71.0 - - - - 0.0% USD 225 Hemore Hodgeman Hetmore, KS 51.	2				7.0			
USD 216 Deerfield Keamy Deerfield, KS 58.0 1.0 - 1.0 1.7% USD 217 Rolla Morton Rolla, KS 45.0 2.0 - 2.0 4.4% 4.4% 4.5%	3					=		
USD 218 Elkhart Morton Elkhart, KS 102.0 1.0 - 1.0 1.0 1.0% USD 219 Minneola Clark Minneola, KS 39.0 0.0% USD 220 Ashland Clark Ashland, KS 41.0 0.0% USD 223 Barnes Washington Barnes, KS 65.0 10.0 10.0 15.4% USD 223 Barnes Washington Clifton, KS 53.0 3.0 3.0 5.7% USD 224 Clifton-Clyde Washington Clifton, KS 53.0 3.0 3.0 5.7% USD 225 Fowler Meade Fowler, KS 30.0 0.0% USD 226 Meade Meade KS 71.0 0.0% USD 227 Jetmore Hodgeman Hanston, KS 2.0 2.0 2.0 10.0% USD 228 Hanston Hodgeman Hanston, KS 2.0 2.0 2.0 10.0% USD 229 Blue Valley Johnson Overland Park, KS 30.00.0 15.0 49.0 66.0 2.1% USD 230 Spring Hill Johnson Gardner, KS 788.0 3.0 7.0 10.0 13.% USD 231 Gardner Johnson Gardner, KS 788.0 3.0 7.0 10.0 12.4% USD 232 De Soto Johnson De Soto, KS 867.0 7.0 14.0 21.0 12.0 24.% USD 233 Olathe Johnson Fort Scott, KS 328.0 6.0 7.0 14.0 21.0 12.0 24.% USD 235 Uniontown Bourbon Uniontown, KS 78.0 2.0 - 2.0 2.0 2.0 2.0 2.0 2.0 2.0 2.0 2.0 2.0						_		
USD 219 Minneola Clark Minneola, KS 39.0 0.0% USD 220 Ashland Clark Ashland, KS 41.0 0.0% USD 223 Barnes Washington Barnes, KS 65.0 10.0 - 10.0 15.4% USD 224 Clifton-Clyde Washington Clifton, KS 53.0 3.0 - 10.0 5.7% USD 224 Clifton-Clyde Washington Clifton, KS 53.0 3.0 - 0.0 10.0 5.7% USD 225 Fowler Meade Fowler, KS 30.0 0.0% USD 226 Meade Meade Meade, KS 71.0 0.0% USD 226 Hanston Hodgeman Jetmore, KS 51.0 1.0 3.0 4.0 7.8% USD 228 Hanston Hodgeman Hanston, KS 2.0 2.0 2.0 100.0% USD 229 Blue Valley Johnson Overland Park, KS 3,000 15.0 49.0 64.0 21.% USD 230 Spring Hill Johnson Spring Hill, KS 324.0 1.0 3.0 4.0 12.% USD 231 Gardner Johnson Gardner, KS 788.0 3.0 7.0 10.0 12.% USD 232 De Soto Johnson De Soto, KS 867.0 7.0 14.0 21.0 24.% USD 233 Olathe Johnson Fort Scott, KS 328.0 6.0 7.0 13.0 71.0 1.7% USD 235 Uniontown Bourbon Fort Scott, KS 328.0 6.0 7.0 13.0 13.0 4.0% USD 235 Uniontown Bourbon Uniontown, KS 78.0 2.0 2.0 2.0 2.6% USD 237 Smith Center Smith Smith Center, KS 69.0 6.0 7.0 1.0 13.0 4.0% USD 237 Smith Center Smith Smith Center, KS 69.0 6.0 - 6.0 5.0 5.1% USD 237 Smith Center Smith Smith Center, KS 69.0 6.0 - 6.0 5.0 5.0 5.1% USD 237 Smith Center Smith Smith Center, KS 69.0 4.0 1.0 5.0 5.1% USD 237 Smith Center Smith Smith Center, KS 69.0 4.0 1.0 5.0 5.1% USD 237 Smith Center Ottawa Minneapolis, KS 88.0 4.0 1.0 5.0 5.0 5.1% USD 240 Twin Valley Ottawa Minneapolis, KS 88.0 4.0 1.0 5.0 5.1% USD 240 Twin Valley Ottawa Minneapolis, KS 88.0 4.0 1.0 5.0 5.1% USD 240 Twin Valley Ottawa Minneapolis, KS 88.0 4.0 5.0 5.0 5.1% USD 240 Twin Valley Ottawa Minneapolis, KS 88.0 4.0 5.0 5.0 5.1% USD 240 Twin Valley Ottawa Minneapolis, KS 88.0 4.0 5.0 5.0 5.1% USD 240 Twin Valley Ottawa Minneapolis, KS 88.0 4.0 5.0 5.0 5.1% USD 240 Twin Valley Ottawa Minneapolis, KS 88.0 4.0 5.0 5.0 5.1% USD 240 Twin Valley Ottawa Minneapolis, KS 88.0 4.0 5.0 5.0 5.1% USD 240 Twin Valley Ottawa Minneapolis, KS 88.0 4.0 5.0 5.0 5.1% USD 240 Twin Valley Ottawa Minneapolis, KS 88.0 4.0						-		
USD 219 Minneola Clark Minneola, KS 39.0 0.0% USD 220 Ashland Clark Ashland, KS 41.0 0.0% USD 223 Barnes Washington Barnes, KS 65.0 10.0 - 10.0 15.4% USD 223 Earnes Washington Clifton, KS 53.0 3.0 - 10.0 15.4% USD 224 Clifton-Clyde Washington Clifton, KS 53.0 3.0 - 0.0 3.0 5.7% USD 225 Fowler Meade Fowler, KS 30.0 0.0% USD 226 Meade Meade Meade, KS 71.0 0.0% USD 226 Meade Meade Meade, KS 71.0 1.0 0.0% USD 227 Jetmore Hodgeman Jetmore, KS 51.0 1.0 1.0 3.0 4.0 7.8% USD 228 Hanston Hodgeman Hanston, KS 2.0 2.0 2.0 100.0% USD 229 Blue Valley Johnson Overland Park, KS 3,000 15.0 49.0 64.0 21.% USD 230 Spring Hill Johnson Spring Hill, KS 324.0 1.0 3.0 4.0 12.% USD 231 Gardner Johnson Gardner, KS 788.0 3.0 7.0 10.0 12.% USD 232 De Soto Johnson De Soto, KS 867.0 7.0 14.0 21.0 24.% USD 233 Olathe Johnson Port Scott, KS 328.0 6.0 7.0 14.0 21.0 12.0 24.% USD 235 Uniontown Bourbon Uniontown, KS 78.0 2.0 2.0 2.0 2.6% USD 235 Uniontown Bourbon Uniontown, KS 78.0 2.0 2.0 2.0 2.6% USD 235 Uniontown Bourbon Uniontown, KS 78.0 2.0 2.0 2.0 2.6% USD 237 Smith Center Smith Smith Center, KS 69.0 6.0 6.0 8.7% USD 237 Smith Center Smith Smith Center, KS 69.0 6.0 6.0 8.7% USD 237 Smith Center Smith Smith Center, KS 69.0 4.0 1.0 5.0 5.1% USD 237 Smith Center Ottawa Minneapolis, KS 98.0 4.0 1.0 5.0 5.1% USD 230 Twin Valley Ottawa Minneapolis, KS 98.0 4.0 1.0 5.0 5.1% USD 240 Twin Valley Ottawa Minneapolis, KS 98.0 4.0 1.0 5.0 5.1% USD 240 Twin Valley Ottawa Minneapolis, KS 98.0 4.0 1.0 5.0 5.1% USD 240 Twin Valley Ottawa Bennington, KS 87.0 4.0 5.0 5.1% USD 240 Twin Valley Ottawa Minneapolis, KS 88.0 4.0 5.0 5.0 5.1% USD 240 Twin Valley Ottawa Minneapolis, KS 88.0 4.0 5.0 5.0 5.1% USD 240 Twin Valley Ottawa Bennington, KS 87.0 4.0 5.0 5.0 5.1% USD 240 Twin Valley Ottawa Minneapolis, KS 98.0 4.0 5.0 5.0 5.1% USD 240 Twin Valley Ottawa Bennington, KS 87.0 4.0 5.0 5.0 5.1% USD 240 Twin Valley Ottawa Bennington, KS 87.0 4.0 5.0 5.0 5.1% USD 240 Twin Valley Ottawa	USD 218 Fikhart	Morton	Elkhart KS	102.0	1.0	_	1.0	1.0%
USD 220 Ashland Clark Ashland, KS 41.0 - - - - 0.0% USD 223 Barnes Washington Barnes, KS 65.0 10.0 - 10.0 15.4% USD 224 Clifton-Clyde Washington Clifton, KS 53.0 3.0 - 3.0 5.7% USD 225 Fowler Meade Fowler, KS 30.0 - - - 0.0% USD 226 Meade Meade Meade, KS 71.0 - - - 0.0% USD 227 Jetmore Hodgeman Jetmore, KS 51.0 1.0 3.0 4.0 7.8% USD 228 Hanston¹ Hodgeman Hanston, KS 2.0 2.0 - 2.0 100.0% USD 229 Blue Valley Johnson Overland Park, KS 3,000.0 15.0 49.0 64.0 2.1% USD 230 Spring Hill Johnson Spring Hill, KS 324.0 1.0 3.0 4.0 1.2% USD 230 Spring Hill Johnson Gardner, KS						-		
USD 223 Barnes Washington Barnes, KS 65.0 10.0 - 10.0 15.4% USD 224 Clifton-Clyde Washington Clifton, KS 53.0 3.0 - 3.0 5.7% USD 225 Fowler Meade Fowler, KS 30.0 - - - 0.0% USD 226 Meade Meade Meade, KS 71.0 - - - 0.0% USD 227 Jetmore Hodgeman Jetmore, KS 51.0 1.0 3.0 4.0 7.8% USD 228 Hanston¹ Hodgeman Hanston, KS 2.0 2.0 - 2.0 100.0% USD 229 Blue Valley Johnson Overland Park, KS 3,000.0 15.0 49.0 64.0 2.1% USD 230 Spring Hill Johnson Spring Hill, KS 324.0 1.0 3.0 4.0 1.2% USD 231 Gardner Johnson Gardner, KS 788.0 3.0 7.0 10.0 1.3% USD 232 De Soto Johnson De Soto, KS 867						-		
USD 224 Clifton-Clyde Washington Clifton, KS 53.0 3.0 - 3.0 5.7% USD 225 Fowler Meade Fowler, KS 30.0 0.0% USD 225 Fowler Meade Meade, KS 71.0 0.0% USD 226 Meade Meade Meade, KS 71.0 0.0% USD 227 Jetmore Hodgeman Jetmore, KS 51.0 1.0 3.0 4.0 7.8% USD 228 Hanston Hodgeman Hanston, KS 2.0 2.0 2.0 100.0% USD 229 Blue Valley Johnson Overland Park, KS 3,000.0 15.0 49.0 64.0 2.1% USD 230 Spring Hill Johnson Spring Hill, KS 324.0 1.0 3.0 44.0 1.2% USD 231 Gardner Johnson Gardner, KS 788.0 3.0 7.0 10.0 11.0 13.% USD 232 De Soto Johnson De Soto, KS 867.0 7.0 14.0 21.0 24.% USD 234 Fort Scott Bourbon Fort Scott, KS 328.0 6.0 7.0 14.0 21.0 12.0 24.% USD 235 Uniontown Bourbon Fort Scott, KS 328.0 6.0 7.0 13.0 13.0 4.0% USD 235 Uniontown Bourbon Fort Scott, KS 328.0 6.0 7.0 13.0 13.0 4.0% USD 235 Uniontown Bourbon Uniontown, KS 78.0 2.0 - 2.0 2.0 2.6% USD 239 North Ottawa County Ottawa Minneapolis, KS 98.0 4.0 1.0 5.0 5.1% USD 239 North Ottawa County Ottawa Minneapolis, KS 98.0 4.0 1.0 5.0 5.1% USD 240 Twin Valley Ottawa Minneapolis, KS 98.0 4.0 1.0 5.0 5.1% USD 240 Twin Valley Ottawa Minneapolis, KS 87.0 4.0 1.0 5.0 5.1% USD 240 Twin Valley Ottawa Minneapolis, KS 87.0 4.0 1.0 5.0 5.1% USD 240 Twin Valley Ottawa Minneapolis, KS 87.0 4.0 1.0 5.0 5.1% USD 240 Twin Valley Ottawa Minneapolis, KS 87.0 4.0 5.0 5.1% USD 240 Twin Valley Ottawa Minneapolis, KS 87.0 4.0 5.0 5.1% USD 240 Twin Valley Ottawa Minneapolis, KS 87.0 4.0 5.0 5.1% USD 240 Twin Valley Ottawa Minneapolis, KS 87.0 4.0 5.0 5.1% USD 240 Twin Valley Ottawa Minneapolis, KS 87.0 4.0 5.0 5.1% USD 240 Twin Valley Ottawa Minneapolis, KS 87.0 4.0 5.0 5.1% USD 240 Twin Valley Ottawa Minneapolis, KS 87.0 4.0 5.0 5.1% USD 240 Twin Valley Ottawa Minneapolis, KS 87.0 4.0 5.0 5.0 5.1% USD 240 Twin Valley Ottawa Minneapolis, KS 87.0 4.0 5.0 5.0 5.1% USD 240 Twin Valley Ottawa Minneapolis, KS 87.0 4.0 5.0 5.0 5.1% USD 240 Twin Valley Ottawa Minneapolis, KS 87.0 4.0 5.0 5.0 5.1% USD 240 Twin Valley Ottawa Minneapolis, KS 87.0 4.0 5.0 5.0 5.						-		
USD 225 Fowler Meade Meade Meade, KS 71.0 0.0% USD 226 Meade Meade Meade, KS 71.0 0.0% USD 227 Jetmore Hodgeman Jetmore, KS 51.0 1.0 3.0 4.0 7.8% USD 228 Hanston¹ Hodgeman Hanston, KS 2.0 2.0 2.0 100.0% USD 229 Blue Valley Johnson Overland Park, KS 3,000.0 15.0 49.0 64.0 21.% USD 230 Spring Hill Johnson Spring Hill, KS 324.0 1.0 3.0 4.0 1.2% USD 231 Gardner Johnson Gardner, KS 788.0 3.0 7.0 10.0 12.% USD 232 De Soto Johnson De Soto, KS 867.0 7.0 14.0 21.0 24.% USD 233 Olathe Johnson Diathe, KS 4,121.0 40.0 31.0 71.0 17.0 17.% USD 234 Fort Scott Bourbon Fort Scott, KS 328.0 6.0 7.0 13.0 13.0 4.0% USD 235 Uniontown Bourbon Uniontown, KS 78.0 2.0 - 2.0 2.0 2.0 2.0 2.0 2.0 2.0 2.0 2.0 2.0						-		
USD 226 Meade Meade Meade, KS 71.0 0.0% USD 227 Jetmore Hodgeman Jetmore, KS 51.0 1.0 3.0 4.0 7.8% USD 228 Hanston¹ Hodgeman Hanston, KS 2.0 2.0 - 2.0 100.0% USD 229 Blue Valley Johnson Overland Park, KS 3,000.0 15.0 49.0 64.0 2.1% USD 230 Spring Hill Johnson Spring Hill, KS 324.0 1.0 3.0 4.0 1.2% USD 231 Gardner Johnson Gardner, KS 788.0 3.0 7.0 10.0 1.3% USD 232 De Soto Johnson De Soto, KS 867.0 7.0 14.0 21.0 2.4% USD 233 Olathe Johnson Olathe, KS 4,121.0 40.0 31.0 71.0 1.7% USD 234 Fort Scott Bourbon Fort Scott, KS 328.0 6.0 7.0 13.0 71.0 1.7% USD 235 Uniontown Bourbon Uniontown, KS 78.0 2.0 - 2.0 2.0 2.6% USD 237 Smith Center Smith Smith Center, KS 69.0 6.0 - 6.0 5.7% USD 239 North Ottawa County Ottawa Minneapolis, KS 98.0 4.0 1.0 5.0 5.1% USD 240 Twin Valley Ottawa Bennington, KS 87.0 4.0 1.0 5.0 5.1%	•	-				-	3.0	
USD 227 Jetmore Hodgeman Uniformerered With Exemption (No. 1) 1.0 3.0 4.0 7.8% USD 228 Hanston Uniform With Uniform With Uniform With Uniform With Uniform With Uniform With With Uniform With With With With With With With With						-	-	
USD 228 Hanston ¹ Hodgeman Hanston, KS 2.0 2.0 - 2.0 49.0 64.0 100.0% USD 229 Blue Valley Johnson Overland Park, KS 3,000.0 15.0 49.0 64.0 2.1% USD 230 Spring Hill Johnson Spring Hill, KS 324.0 1.0 3.0 4.0 1.2% USD 231 Gardner Johnson Gardner, KS 788.0 3.0 7.0 10.0 13.% USD 232 De Soto Johnson De Soto, KS 867.0 7.0 14.0 21.0 2.4% USD 232 Olathe Johnson Olathe, KS 4,121.0 40.0 31.0 71.0 17.% USD 234 Fort Scott Bourbon Fort Scott, KS 328.0 6.0 7.0 13.0 71.0 17.% USD 235 Uniontown Bourbon Fort Scott, KS 328.0 6.0 7.0 13.0 40.% USD 235 Uniontown Bourbon Uniontown, KS 78.0 2.0 - 2.0 2.6% USD 237 Smith Center Smith Smith Center, KS 69.0 6.0 - 6.0 5.7% USD 239 North Ottawa County Ottawa Minneapolis, KS 98.0 4.0 1.0 5.0 5.1% USD 240 Twin Valley Ottawa Bennington, KS 87.0 4.0 7.0 11.0 12.6%						2.0	4.0	
USD 239 Blue Valley Johnson Overland Park, KS 3,000.0 15.0 49.0 64.0 2.1% USD 230 Spring Hill Johnson Spring Hill, KS 324.0 1.0 3.0 4.0 1.2% USD 231 Gardner Johnson Gardner, KS 788.0 3.0 7.0 10.0 1.3% USD 232 De Soto Johnson De Soto, KS 867.0 7.0 14.0 21.0 2.4% USD 233 Olathe Johnson Olathe, KS 4,121.0 40.0 31.0 71.0 1.7% USD 234 Fort Scott Bourbon Fort Scott, KS 328.0 6.0 7.0 13.0 4.0% USD 235 Uniontown Bourbon Uniontown, KS 78.0 2.0 - 2.0 2.6% USD 237 Smith Center Smith Smith Center, KS 69.0 6.0 - 6.0 8.7% USD 239 North Ottawa County Ottawa Minneapolis, KS 98.0 4.0 1.0 5.0 5.1% USD 240 Twin Valley Otta			•			3.0		
USD 230 Spring Hill Johnson Spring Hill, KS 324.0 1.0 3.0 4.0 1.2% USD 231 Gardner Johnson Gardner, KS 788.0 3.0 7.0 10.0 1.3% USD 232 De Soto Johnson De Soto, KS 867.0 7.0 14.0 21.0 24.% USD 233 Olathe Johnson Olathe, KS 4,121.0 40.0 31.0 71.0 1.7% USD 234 Fort Scott Bourbon Fort Scott, KS 328.0 6.0 7.0 13.0 40.% USD 235 Uniontown Bourbon Uniontown, KS 78.0 2.0 - 2.0 2.6% USD 237 Smith Center Smith Smith Center, KS 69.0 6.0 - 6.0 8.7% USD 239 North Ottawa County Ottawa Minneapolis, KS 98.0 4.0 1.0 5.0 5.1% USD 240 Twin Valley Ottawa Bennington, KS 87.0 4.0 7.0 11.0 15.0 12.6%						-		
USD 231 Gardner Johnson Gardner, KS 788.0 3.0 7.0 10.0 1.3% USD 232 De Soto Johnson De Soto, KS 867.0 7.0 14.0 21.0 2.4% USD 233 Olathe Johnson Olathe, KS 4,121.0 40.0 31.0 71.0 1.7% USD 234 Fort Scott Bourbon Fort Scott, KS 328.0 6.0 7.0 13.0 40.% USD 235 Uniontown Bourbon Uniontown, KS 78.0 2.0 - 2.0 2.6% USD 237 Smith Center Smith Smith Center, KS 69.0 6.0 - 6.0 8.7% USD 237 Smith Center Oltawa Minneapolis, KS 98.0 4.0 1.0 5.0 51.% USD 240 Twin Valley Ottawa Bennington, KS 87.0 4.0 7.0 11.0 12.6%	USD 229 Blue Valley	Jonnson	Overland Park, KS	3,000.0	15.0	49.0	64.0	2.1%
USD 232 De Soto Johnson De Soto, KS 867.0 7.0 14.0 21.0 2.4% USD 233 Olathe Johnson Olathe, KS 4,121.0 40.0 31.0 71.0 17.7% USD 234 Fort Scott Bourbon Fort Scott, KS 328.0 6.0 7.0 13.0 40.% USD 235 Uniontown Bourbon Uniontown, KS 78.0 2.0 - 2.0 2.6% USD 237 Smith Center Smith Smith Center, KS 69.0 6.0 - 6.0 8.7% USD 239 North Ottawa County Ottawa Minneapolis, KS 98.0 4.0 1.0 5.0 5.1% USD 240 Twin Valley Ottawa Bennington, KS 87.0 4.0 7.0 11.0 12.6%		*						
USD 233 Olathe Johnson Olathe, KS 4,121.0 40.0 31.0 71.0 1.7% USD 234 Fort Scott Bourbon Fort Scott, KS 328.0 6.0 7.0 13.0 4.0% USD 235 Uninotown Bourbon Uninotown, KS 78.0 2.0 - 2.0 2.6% USD 237 Smith Center Smith Smith Center, KS 69.0 6.0 - 6.0 8.7% USD 239 North Ottawa County Ottawa Minneapolis, KS 98.0 4.0 1.0 5.0 5.1% USD 240 Twin Valley Ottawa Bennington, KS 87.0 4.0 7.0 11.0 12.6%		*						
USD 234 Fort Scott Bourbon Fort Scott, KS 328.0 6.0 7.0 13.0 4.0% USD 235 Uniontown Bourbon Uniontown, KS 78.0 2.0 - 2.0 2.6% USD 237 Smith Center Smith Smith Center, KS 69.0 6.0 - 6.0 8.7% USD 239 North Ottawa County Ottawa Minneapolis, KS 98.0 4.0 1.0 5.0 5.1% USD 240 Twin Valley Ottawa Bennington, KS 87.0 4.0 7.0 11.0 12.6%								
USD 235 Uniontown Bourbon Uniontown, KS 78.0 2.0 - 2.0 2.6% USD 237 Smith Center Smith Smith Center, KS 69.0 6.0 - 60.0 8.7% USD 239 North Ottawa County Ottawa Minneapolis, KS 98.0 4.0 1.0 5.0 5.1% USD 240 Twin Valley Ottawa Bennington, KS 87.0 4.0 7.0 11.0 12.6%		*						
USD 237 Smith Center Smith Smith Center, KS 69.0 6.0 - 6.0 8.7% USD 239 North Ottawa County Ottawa Minneapolis, KS 98.0 4.0 1.0 5.0 5.1% USD 240 Twin Valley Ottawa Bennington, KS 87.0 4.0 7.0 11.0 12.6%	USD 234 Fort Scott	Bourbon	Fort Scott, KS	328.0	6.0	7.0		
USD 239 North Ottawa County Ottawa Minneapolis, KS 98.0 4.0 1.0 5.0 5.1% USD 240 Twin Valley Ottawa Bennington, KS 87.0 4.0 7.0 11.0 12.6%	USD 235 Uniontown	Bourbon		78.0	2.0	-	2.0	
USD 240 Twin Valley Ottawa Bennington, KS 87.0 4.0 7.0 11.0 12.6%	USD 237 Smith Center	Smith	Smith Center, KS	69.0	6.0	-	6.0	8.7%
	USD 239 North Ottawa County	Ottawa	Minneapolis, KS	98.0	4.0	1.0	5.0	5.1%
USD 241 Wallace County Schools Wallace Sharon Springs, KS 36.0 - 1.0 1.0 2.8%	USD 240 Twin Valley	Ottawa	Bennington, KS	87.0	4.0	7.0	11.0	12.6%
	USD 241 Wallace County Schools	Wallace	Sharon Springs, KS	36.0	-	1.0	1.0	2.8%

 $^{^{\}rm 1}$ USD 228 Hanston disorganized after 2011 and transferred its territory to USD 227 Jetmore



UPDATED

Active USDs	County	City	Active KPERS Members	Working After Retirement for Same Employer	Working After + Retirement for Different Employer	Working After Retirement Participants	Proportion of Working After Retirement to Active KPERS Members
USD 242 Weskan	Wallace	Weskan, KS	26.0	Sume Employer	Different Employer		0.0%
USD 243 Lebo-Waverly	Coffey	Waverly, KS	88.0	12.0	7.0	19.0	21.6%
USD 244 Burlington	Coffey	Burlington, KS	200.0	3.0	2.0	5.0	2.5%
USD 245 Leroy-Gridley	Coffey	LeRoy, KS	57.0	2.0	2.0	2.0	3.5%
USD 246 Arma	Crawford	Arma, KS	85.0	4.0	3.0	7.0	8.2%
USD 247 Cherokee	Crawford	Cherokee, KS	113.0	3.0	5.0	3.0	2.7%
USD 248 Girard	Crawford	Girard, KS	113.0	5.0	-	5.0	4.4%
USD 249 Frontenac	Crawford	Frontenac, KS	102.0	2.0	3.0	5.0	4.9%
USD 250 Pittsburg	Crawford	Pittsburg, KS	382.0	13.0	12.0	25.0	6.5%
USD 251 North Lyon	Lyon	Americus, KS	80.0	-	6.0	6.0	7.5%
202 201 North Byon	2,011	Timericas, To	00.0		0.0	0.0	7.570
USD 252 Southern Lyon County	Lyon	Hartford, KS	78.0	2.0	4.0	6.0	7.7%
USD 253 Emporia	Lyon	Emporia, KS	905.0	15.0	12.0	27.0	3.0%
USD 254 Barber County North	Barber	Medicine Lodge, KS	72.0	3.0	2.0	5.0	6.9%
USD 255 South Barber County	Barber	Kiowa, KS	45.0	4.0	-	4.0	8.9%
USD 256 Marmaton Valley	Allen	Moran, KS	55.0	5.0	2.0	7.0	12.7%
USD 257 Iola	Allen	Iola, KS	229.0	15.0	6.0	21.0	9.2%
USD 258 Humboldt	Allen	Humboldt, KS	79.0	2.0	-	2.0	2.5%
USD 259 Wichita	Sedgwick	Wichita, KS	6,778.0	81.0	15.0	96.0	1.4%
USD 260 Derby	Sedgwick	Derby, KS	1,010.0	9.0	20.0	29.0	2.9%
USD 261 Haysville	Sedgwick	Haysville, KS	788.0	22.0	23.0	45.0	5.7%
USD 262 Valley Center	Sedgwick	Valley Center, KS	288.0	4.0	8.0	12.0	4.2%
USD 263 Mulvane	Sedgwick	Mulvane, KS	305.0	1.0	13.0	14.0	4.6%
USD 264 Clearwater	Sedgwick	Clearwater, KS	154.0	3.0	3.0	6.0	3.9%
USD 265 Goddard	Sedgwick	Goddard, KS	643.0	14.0	6.0	20.0	3.1%
USD 266 Maize	Sedgwick	Maize, KS	713.0	10.0	4.0	14.0	2.0%
USD 267 Renwick	Sedgwick	Andale, KS	249.0	13.0	4.0	17.0	6.8%
USD 268 Cheney	Sedgwick	Cheney, KS	121.0	3.0	1.0	4.0	3.3%
USD 269 Palco	Rooks	Palco, KS	35.0	1.0	1.0	2.0	5.7%
USD 270 Plainville	Rooks	Plainville, KS	63.0	-	1.0	1.0	1.6%
USD 271 Stockton	Rooks	Stockton, KS	43.0	-	1.0	1.0	2.3%
USD 272 Waconda	Mitchell	Cawker City, KS	52.0	8.0	2.0	10.0	19.2%
USD 273 Beloit	Mitchell	Beloit, KS	250.0	2.0	4.0	6.0	2.4%
USD 274 Oakley	Logan	Oakley, KS	63.0	2.0	-	-	0.0%
USD 275 Triplains	Logan	Winona, KS	21.0	_	_	_	0.0%
USD 281 Hill City	Graham	Hill City, KS	53.0	1.0	-	1.0	1.9%
USD 282 West Elk	Elk	Howard, KS	121.0	7.0	1.0	8.0	6.6%
USD 283 Elk Valley	Elk	Longton, KS	23.0	8.0	5.0	13.0	56.5%
USD 284 Chase County	Chase	Cottonwood Falls, KS		1.0	1.0	2.0	2.7%
USD 285 Cedar Vale	Chautauqua	Cedar Vale, KS	24.0	-	1.0	1.0	4.2%
USD 286 Chautauqua County	Chautauqua		62.0	-	1.0	1.0	1.6%
	-						
USD 287 West Franklin	Franklin	Pomona, KS	108.0	7.0	3.0	10.0	9.3%
USD 288 Central Heights	Franklin	Richmond, KS	83.0	1.0	2.0	3.0	3.6%
USD 289 Wellsville	Franklin	Wellsville, KS	116.0	1.0	3.0	4.0	3.4%
USD 290 Ottawa	Franklin	Ottawa, KS	374.0	6.0	7.0	13.0	3.5%
USD 291 Grinnell	Gove	Grinnell, KS	15.0	2.0	2.0	4.0	26.7%
USD 292 Wheatland	Gove	Grainfield, KS	24.0	3.0	-	3.0	12.5%
USD 293 Quinter	Gove	Quinter, KS	59.0	-	2.0	2.0	3.4%
USD 294 Oberlin	Decatur	Oberlin, KS	63.0	10.0	1.0	11.0	17.5%
USD 297 St Francis Schools	Cheyenne	St Francis, KS	56.0	4.0	1.0	5.0	8.9%
USD 298 Lincoln	Lincoln	Lincoln, KS	65.0	4.0	1.0	5.0	7.7%

5/8/2013 2 of 6

UPDATED

Active USDs	County	City	Active KPERS Members	Working After Retirement for Same Employer	Working After + Retirement for = Different Employer	Working After Retirement Participants	Proportion of Working After Retirement to Active KPERS Members
USD 299 Sylvan Grove	Lincoln	Sylvan Grove, KS	39.0	3.0	2.0	5.0	12.8%
USD 300 Commanche County	Comanche	Coldwater, KS	46.0	0.0	1.0	1.0	2.2%
USD 303 Ness City	Ness	Ness City, KS	45.0	-	3.0	3.0	6.7%
USD 303 Recreation Commission	Ness	Ness City, KS	1.0	-	5.0	5.0	0.0%
USD 305 Salina	Saline	Salina, KS	1,590.0	31.0	12.0	43.0	2.7%
USD 306 SE of Saline	Saline	Gypsum, KS	88.0	9.0	12.0	9.0	10.2%
USD 307 Ell-Saline	Saline	Brookville, KS	68.0	9.0	3.0	3.0	4.4%
				21.0			
USD 308 Hutchinson USD 309 Nickerson	Reno Reno	Hutchinson, KS Hutchinson, KS	851.0 183.0	31.0 6.0	20.0 1.0	51.0 7.0	6.0% 3.8%
USD 309 Nickerson USD 310 Fairfield	Reno Reno		68.0	6.0	1.0	7.0	3.8% 0.0%
	Keno	Langdon, KS	08.0	-	-	-	
USD 311 Pretty Prairie	Reno	Pretty Prairie, KS	41.0	6.0	1.0	7.0	17.1%
USD 312 Haven	Reno	Haven, KS	161.0	1.0	5.0	6.0	3.7%
USD 313 Buhler	Reno	Buhler, KS	316.0	17.0	12.0	29.0	9.2%
USD 314 Brewster	Thomas	Brewster, KS	21.0	5.0	2.0	7.0	33.3%
USD 315 Colby	Thomas	Colby, KS	139.0	7.0	4.0	11.0	7.9%
USD 316 Golden Plains	Thomas	Selden, KS	44.0	1.0	1.0	2.0	4.5%
USD 320 Wamego	Pottawatomi	ie Wamego, KS	345.0	3.0	12.0	15.0	4.3%
USD 321 Kaw Valley	Pottawatomi	ie St. Marys, KS	213.0	4.0	1.0	5.0	2.3%
USD 322 Onaga-Havensville-Wheate			48.0	1.0	2.0	3.0	6.3%
USD 323 Rock Creek	Pottawatomi	ie Westmoreland, KS	121.0	4.0	2.0	6.0	5.0%
USD 325 Phillipsburg	Phillips	Phillipsburg, KS	80.0	7.0	1.0	8.0	10.0%
USD 326 Logan	Phillips	Logan, KS	34.0	3.0	1.0	4.0	11.8%
USD 327 Ellsworth	Ellsworth	Ellsworth, KS	90.0	7.0	1.0	8.0	8.9%
USD 329 Mill Creek Valley	Wabaunsee	Alma, KS	77.0	1.0	7.0	8.0	10.4%
USD 330 Mission Valley	Wabaunsee	Eskridge, KS	113.0	3.0	5.0	8.0	7.1%
USD 331 Kingman-Norwich	Kingman	Kingman, KS	141.0	5.0	4.0	9.0	6.4%
USD 332 Cunningham	Kingman	Cunningham, KS	38.0	1.0	-	1.0	2.6%
USD 333 Concordia	Cloud	Concordia, KS	300.0	14.0	3.0	17.0	5.7%
USD 334 Southern Cloud County	Cloud	Miltonvale, KS	54.0	-	-	-	0.0%
USD 335 North Jackson	Jackson	Holton, KS	54.0	4.0	2.0	6.0	11.1%
USD 336 Holton	Jackson	Holton, KS	281.0	13.0	4.0	17.0	6.0%
USD 337 Royal Valley	Jackson	Mayetta, KS	149.0	-	1.0	1.0	0.7%
USD 338 Valley Falls	Jefferson	Valley Falls, KS	62.0	1.0	1.0	2.0	3.2%
USD 339 Jefferson County North	Jefferson	Winchester, KS	72.0	3.0	2.0	5.0	6.9%
USD 340 Jefferson West	Jefferson	Meriden, KS	110.0	1.0	-	1.0	0.9%
USD 341 Oskaloosa	Jefferson	Oskaloosa, KS	87.0	4.0	2.0	6.0	6.9%
USD 342 McLouth	Jefferson	McLouth, KS	70.0	1.0	1.0	2.0	2.9%
USD 343 Perry	Jefferson	Perry, KS	131.0	2.0	3.0	5.0	3.8%
USD 344 Pleasanton	Linn	Pleasanton, KS	53.0	_	1.0	1.0	1.9%
USD 345 Seaman	Shawnee	Topeka, KS	595.0	14.0	11.0	25.0	4.2%
USD 346 Jayhawk	Linn	Mound City, KS	68.0	3.0	2.0	5.0	7.4%
USD 347 Kinsley-Offerle	Edwards	Kinsley, KS	68.0	6.0	1.0	7.0	10.3%
USD 348 Baldwin City	Douglas	Baldwin City, KS	183.0	5.0	2.0	7.0	3.8%
USD 349 Stafford	Stafford	Stafford, KS	48.0	1.0	-	1.0	2.1%
USD 350 Recreation Commission	Stafford	St. John, KS	1.0	-	-	-	0.0%
USD 350 St John-Hudson	Stafford	St. John, KS	52.0	8.0	2.0	10.0	19.2%
USD 351 Macksville	Stafford	Macksville, KS	52.0	1.0	1.0	2.0	3.8%
USD 352 Goodland	Sherman	Goodland, KS	170.0	3.0		3.0	1.8%
USD 353 Recreation Comm	Sumner	Wellington, KS	5.0	-	=		0.0%
USD 353 Wellington	Sumner	Wellington, KS	311.0	-	9.0	9.0	2.9%
USD 355 Ellinwood	Barton	Ellinwood, KS	70.0	-	-	-	0.0%
USD 356 Conway Springs	Sumner	Conway Springs, KS	77.0	4.0	-	4.0	5.2%
USD 357 Belle Plaine	Sumner	Belle Plaine, KS	109.0	1.0	-	1.0	0.9%
USD 358 Oxford	Sumner	Oxford, KS	56.0	=	-	=	0.0%
USD 359 Argonia Public Schools	Sumner	Argonia, KS	35.0	-	-	-	0.0%
USD 360 Caldwell	Sumner	Caldwell, KS	35.0	2.0	-	2.0	5.7%
USD 361 Anthony-Harper	Harper	Anthony, KS	144.0	4.0	1.0	5.0	3.5%
USD 362 Prairie View	Linn	LaCygne, KS	158.0	3.0	3.0	6.0	3.8%
USD 363 Holcomb	Finney	Holcomb, KS	118.0	3.0	2.0	5.0	4.2%
USD 364 Marysville	Marshall	Marysville, KS	180.0	6.0	2.0	8.0	4.4%

5/8/2013 3 of 6

UPDATED

Active USDs	County	City	Active KPERS Members	Working After Retirement for Same Employer	Working After + Retirement for = Different Employer	Working After Retirement Participants	Proportion of Working After Retirement to Active KPERS Members
USD 365 Garnett	Anderson	Garnett, KS	140.0	7.0	4.0	11.0	7.9%
USD 366 Woodson	Woodson	Yates Center, KS	71.0	_	_		0.0%
USD 367 Osawatomie	Miami	Osawatomie, KS	157.0	12.0	1.0	13.0	8.3%
USD 368 Paola	Miami	Paola, KS	591.0	14.0	10.0	24.0	4.1%
USD 369 Burrton	Harvey	Burrton, KS	49.0	3.0	2.0	5.0	10.2%
USD 371 Montezuma	Grav	Montezuma, KS	41.0	1.0	2.0	1.0	2.4%
USD 371 Worttezuma USD 372 Silver Lake	Shawnee	Silver Lake, KS	124.0	1.0	2.0	2.0	1.6%
				20.0			
USD 373 Newton	Harvey	Newton, KS	656.0	29.0	22.0	51.0	7.8%
USD 374 Sublette USD 375 Circle	Haskell Butler	Sublette, KS Towanda, KS	90.0 275.0	6.0	1.0 11.0	7.0 17.0	7.8% 6.2%
				6.0	11.0	17.0	
USD 376 Sterling	Rice	Sterling, KS	79.0	-	-	-	0.0%
USD 377 Atchison Co Community	Atchison	Effingham, KS	102.0	7.0	2.0	9.0	8.8%
USD 378 Riley Co	Riley	Riley, KS	91.0	7.0	2.0	9.0	9.9%
USD 379 Clay Center	Clay	Clay Center, KS	324.0	10.0	7.0	17.0	5.2%
USD 380 Vermillion	Marshall	Vermillion, KS	95.0	4.0	1.0	5.0	5.3%
USD 381 Spearville-Windthors	Ford	Spearville, KS	47.0	1.0	-	1.0	2.1%
USD 382 Pratt	Pratt	Pratt, KS	139.0	8.0	2.0	10.0	7.2%
USD 383 Manhattan	Riley	Manhattan, KS	1,224.0	19.0	16.0	35.0	2.9%
USD 384 Blue Valley	Riley	Randolph, KS	43.0	-	-	-	0.0%
USD 385 Andover	Butler	Andover, KS	543.0	7.0	11.0	18.0	3.3%
USD 386 Madison-Virgil	Greenwood	Madison, KS	45.0	-	2.0	2.0	4.4%
USD 387 Altoona-Midway	Wilson	Altoona, KS	37.0	-	5.0	5.0	13.5%
USD 388 Ellis	Ellis	Ellis, KS	61.0	1.0	1.0	2.0	3.3%
USD 389 Eureka	Greenwood	Eureka, KS	129.0	5.0	_	5.0	3.9%
USD 390 Hamilton	Greenwood	Hamilton, KS	21.0	1.0	4.0	5.0	23.8%
USD 392 Osborne County	Osborne	Osborne, KS	52.0	1.0	1.0	2.0	3.8%
USD 393 Solomon	Dickinson	Solomon, KS	60.0	3.0	-	3.0	5.0%
USD 394 Rose Hill	Butler	Rose Hill, KS	198.0	5.0	4.0	4.0	2.0%
USD 395 LaCrosse	Rush	La Crosse, KS	47.0	_	4.0	1.0	0.0%
USD 396 Douglass Public Schools	Butler	Douglass, KS	116.0	4.0	2.0	6.0	5.2%
USD 397 Centre	Marion	Lost Springs, KS	42.0	1.0	-	1.0	2.4%
USD 398 Peabody-Burns	Marion	Peabody, KS	61.0	1.0	2.0	3.0	4.9%
USD 399 Paradise	Russell	Natoma, KS	39.0			-	0.0%
USD 400 Smoky Valley	McPherson	Lindsborg, KS	136.0	8.0	6.0	14.0	10.3%
USD 401 Chase	Rice	Chase, KS	30.0	-	2.0	2.0	6.7%
USD 402 Augusta	Butler	Augusta, KS	260.0	4.0	6.0	10.0	3.8%
USD 403 Otis-Bison	Rush	Otis, KS	37.0	4.0	-	4.0	10.8%
USD 404 Riverton	Cherokee	Riverton, KS	110.0	4.0	_	4.0	3.6%
USD 405 Lyons	Rice	Lyons, KS	235.0	14.0	6.0	20.0	8.5%
USD 407 Russell County	Russell	Russell, KS	165.0	5.0	3.0	8.0	4.8%
-							
USD 408 Marion	Marion	Marion, KS	80.0	7.0	2.0	9.0	11.3%
USD 409 Atchison Public Schools	Atchison	Atchison, KS	297.0	7.0	3.0	10.0	3.4%
USD 410 Durham Hillsboro Lehigh	Marion	Hillsboro, KS	96.0	4.0	-	4.0	4.2%
USD 411 Goessel	Marion	Goessel, KS	44.0	2.0	2.0	4.0	9.1%
USD 412 Hoxie Community Schools	Sheridan	Hoxie, KS	62.0	2.0	-	2.0	3.2%
USD 413 Chanute	Neosho	Chanute, KS	241.0	-	6.0	6.0	2.5%
USD 415 Hiawatha	Brown	Hiawatha, KS	131.0	14.0	-	14.0	10.7%
USD 416 Louisburg	Miami	Louisburg, KS	182.0	3.0	5.0	8.0	4.4%
USD 417 Council Grove	Morris	Council Grove, KS	118.0	2.0	1.0	3.0	2.5%
USD 418 McPherson	McPherson	McPherson, KS	555.0	34.0	16.0	50.0	9.0%
USD 419 Canton-Galva	McPherson	Canton, KS	69.0	3.0	1.0	4.0	5.8%
USD 420 Osage City	Osage	Osage City, KS	90.0	1.0	2.0	3.0	3.3%
USD 421 Lyndon	Osage	Lyndon, KS	62.0	1.0	1.0	2.0	3.2%
USD 422 Kiowa County	Kiowa	Greensburg, KS	43.0	4.0	5.0	9.0	20.9%
USD 423 Moundridge	McPherson	Moundridge, KS	59.0	1.0	2.0	3.0	5.1%
USD 424 Mullinville ²	Kiowa	Mullinville, KS	14.0	-	4.0	4.0	28.6%
USD 426 Pike Valley	Republic	Scandia, KS	36.0	5.0	1.0	6.0	16.7%
USD 428 Great Bend	Barton	Great Bend, KS	583.0	11.0	4.0	15.0	2.6%
USD 429 Troy	Doniphan	Troy, KS	48.0	2.0	1.0	3.0	6.3%
USD 430 South Brown County	Brown	Horton, KS	108.0	-	1.0	1.0	0.9%

 $^{^2}$ USD 424 Mullinville disorganized after 2011 and transferred it's territory to USD 422 Kiowa County

5/8/2013 4 of 6

UPDATED

Active USDs	County	City	Active KPERS Members	Working After Retirement for Same Employer	Working After + Retirement for = Different Employer	Working After Retirement Participants	Proportion of Working After Retirement to Active KPERS Members
USD 431 Hoisington	Barton	Hoisington, KS	103.0	2.0	1.0	3.0	2.9%
USD 432 Victoria	Ellis	Victoria, KS	41.0	2.0	1.0	3.0	7.3%
USD 434 Santa Fe Trail	Osage	Carbondale, KS	149.0	2.0	2.0	4.0	2.7%
USD 435 Abilene	Dickinson	Abilene, KS	200.0	2.0	2.0	4.0	2.0%
USD 436 Caney Valley	Montgomery		115.0	3.0	2.0	3.0	2.6%
USD 437 Auburn-Washburn	Shawnee	Topeka, KS	938.0	9.0	19.0	28.0	3.0%
USD 438 Skyline	Pratt	Pratt, KS	57.0	3.0	1.0	4.0	7.0%
3							
USD 439 Sedgwick Public Schools	Harvey	Sedgwick, KS	68.0	4.0	1.0	5.0	7.4%
USD 440 Halstead	Harvey Nemaha	Halstead, KS Seneca, KS	105.0 112.0	1.0	2.0 2.0	3.0 4.0	2.9% 3.6%
USD 442 Nemaha Valley ³				2.0			
USD 443 Dodge City	Ford	Dodge City, KS	921.0	5.0	4.0	9.0	1.0%
USD 444 Little River	Rice	Little River, KS	47.0	2.0	3.0	5.0	10.6%
USD 445 Coffeyville	Montgomery	Coffeyville, KS	232.0	1.0	2.0	3.0	1.3%
USD 446 Independence	Montgomery	Independence, KS	254.0	4.0	1.0	5.0	2.0%
USD 447 Cherryvale	Montgomery	Cherryvale, KS	117.0	5.0	2.0	7.0	6.0%
USD 448 Inman	McPherson	Inman, KS	65.0	2.0	4.0	6.0	9.2%
USD 449 Easton	Leavenworth	Easton, KS	103.0	1.0	-	1.0	1.0%
USD 450 Shawnee Heights	Shawnee	Tecumseh, KS	524.0	9.0	12.0	21.0	4.0%
USD 451 Baileyville-St Benedict ³	Nemaha	Baileyville, KS	32.0	1.0	=	1.0	3.1%
USD 452 Stanton Co	Stanton	Johnson, KS	77.0	1.0	1.0	2.0	2.6%
USD 453 Leavenworth	Leavenworth	Leavenworth, KS	965.0	16.0	12.0	28.0	2.9%
USD 454 Burlingame Public Schools	Osage	Burlingame, KS	44.0	1.0	2.0	3.0	6.8%
USD 456 Marais Des Cygnes Valley	Osage	Melvern, KS	40.0	4.0	2.0	6.0	15.0%
USD 457 Garden City	Finney	Garden City, KS	1,255.0	14.0	7.0	21.0	1.7%
USD 458 Basehor-Linwood	Leavenworth	2.	207.0	2.0	5.0	7.0	3.4%
USD 459 Bucklin	Ford	Bucklin, KS	39.0		1.0	1.0	2.6%
USD 460 Hesston	Harvey	Hesston, KS	112.0	3.0	2.0	5.0	4.5%
USD 461 Neodesha	Wilson	Neodesha, KS	111.0	-	1.0	1.0	0.9%
USD 462 Central	Cowley	Burden, KS	56.0	3.0	2.0	5.0	8.9%
USD 463 Udall	Cowley	Udall, KS	52.0	2.0	2.0	4.0	7.7%
USD 464 Tonganoxie	Leavenworth	Tonganoxie, KS	208.0	15.0	12.0	27.0	13.0%
USD 465 Winfield	Cowley	Winfield, KS	580.0	26.0	16.0	42.0	7.2%
USD 466 Scott Co	Scott	Scott City, KS	136.0	2.0	-	2.0	1.5%
USD 467 Wichita County Schools	Wichita	Leoti, KS	79.0	3.0	1.0	4.0	5.1%
USD 468 Healy	Lane	Healy, KS	24.0	-	-	-	0.0%
USD 469 Lansing	Leavenworth	•	210.0	1.0	2.0	3.0	1.4%
USD 470 Arkansas City	Cowley	Arkansas City, KS	447.0	2.0	1.0	3.0	0.7%
USD 470 Arkansas City USD 471 Dexter		Dexter, KS	30.0	1.0	1.0	1.0	3.3%
	Cowley		162.0	3.0	4.0	7.0	4.3%
USD 473 Chapman	Dickinson	Chapman, KS			4.0		
USD 474 Haviland	Kiowa	Haviland, KS	23.0	3.0	-	3.0	13.0%
USD 475 Geary Co	Geary	Junction City, KS	1,341.0	12.0	7.0	19.0	1.4%
USD 476 Copeland	Gray	Copeland, KS	24.0	-	1.0	1.0	4.2%
USD 477 Ingalls	Gray	Ingalls, KS	40.0	4.0	1.0	5.0	12.5%
USD 479 Crest	Anderson	Colony, KS	38.0	-	-	-	0.0%
USD 480 Liberal	Seward	Liberal, KS	750.0	1.0	-	1.0	0.1%
USD 481 Rural Vista	Dickinson	White City, KS	63.0	2.0	5.0	7.0	11.1%
USD 482 Dighton	Lane	Dighton, KS	42.0	1.0	=	1.0	2.4%
USD 483 Kismet-Plains	Seward	Plains, KS	114.0	3.0	1.0	4.0	3.5%
USD 484 Fredonia	Wilson	Fredonia, KS	104.0	4.0	3.0	7.0	6.7%
USD 487 Herington	Dickinson	Herington, KS	85.0	-	2.0	2.0	2.4%
USD 489 Hays	Ellis	Hays, KS	604.0	12.0	8.0	20.0	3.3%
USD 490 El Dorado	Butler	El Dorado, KS	877.0	16.0	19.0	35.0	4.0%
USD 491 Eudora	Douglas	Eudora, KS	194.0	3.0	1.0	4.0	2.1%
USD 492 Flinthills	Butler	Rosalia, KS	37.0	1.0	1.0	2.0	5.4%
USD 493 Columbus	Cherokee	Columbus, KS	149.0	4.0	3.0	7.0	4.7%
USD 494 Syracuse	Hamilton	Syracuse, KS	78.0		-	-	0.0%
USD 494 Syracuse USD 495 Fort Larned	Pawnee	Larned, KS	276.0	13.0	14.0	27.0	9.8%
USD 496 Pawnee Heights	Pawnee	Rozel, KS	26.0	2.0	1.0	3.0	11.5%
O .							
USD 497 Lawrence USD 498 Valley Heights	Douglas Marshall	Lawrence, KS Waterville, KS	1,635.0 68.0	15.0 2.0	19.0	34.0 2.0	2.1% 2.9%
COD 470 valley rieights	ividiSildil	vvatervine, No	00.0	2.0	-	2.0	2.9%

 $^{^3}$ USD 442 Nemaha Valley and USD 451 Baileyville-St Benedict consolidated to form USD 115 Nemaha Central after 2011

5/8/2013 5 of 6

UPDATED

Active USDs	County	City	Active KPERS Members	Working After Retirement for Same Employer	+	Working After Retirement for Different Employer	=	Working After Retirement Participants	Proportion of Working After Retirement to Active KPERS Members
USD 499 Galena	Cherokee	Galena, KS	113.0	1.0	-	-	_	1.0	0.9%
USD 500 Kansas City	Wyandotte	Kansas City, KS	3,164.0	30.0		12.0		42.0	1.3%
USD 501 Topeka Public Schools	Shawnee	Topeka, KS	2,364.0	36.0		40.0		76.0	3.2%
USD 502 Lewis	Edwards	Lewis, KS	19.0	-		1.0		1.0	5.3%
USD 503 Parsons	Labette	Parsons, KS	174.0	11.0		2.0		13.0	7.5%
USD 504 Oswego	Labette	Oswego, KS	74.0	4.0		2.0		6.0	8.1%
USD 505 Chetopa	Labette	Chetopa, KS	88.0	2.0		2.0		4.0	4.5%
USD 506 Labette County	Labette	Altamont, KS	214.0	4.0		2.0		6.0	2.8%
USD 507 Satanta	Haskell	Satanta, KS	61.0	1.0		1.0		2.0	3.3%
USD 508 Baxter Springs	Cherokee	Baxter Springs, KS	128.0	7.0		1.0		8.0	6.3%
USD 509 South Haven	Sumner	South Haven, KS	44.0	-		3.0		3.0	6.8%
USD 511 Attica	Harper	Attica, KS	27.0	1.0		-		1.0	3.7%
USD 512 Shawnee Mission	Johnson	Shawnee Mission, KS	3,763.0	25.0		38.0		63.0	1.7%
GRAN	D TOTAL		73,818.0	1,433.0	-	1,070.0	_	2,503.0	3.4%

5/8/2013 6 of 6

	2011 140	Same	Different	Licensed	Total Working
Group	Agency	Employer	Employer	State Nurse	After Retirement
Local	Abilene Free Public Library	-	1.0	-	1.0
Local	Allen County	3.0	-	-	3.0
Local	Anderson County	4.0	2.0	-	6.0
Local	Arrowhead West Inc	3.0	3.0	-	6.0
Local	Atchison County	2.0	-	-	2.0
Local	Attica Hospital District 1	4.0	-	-	4.0
Local	Augusta Public Library	-	1.0	-	1.0
Local	Barton County	3.0	3.0	-	6.0
Local	Bert Nash Community Mental Health	1.0	3.0	-	4.0
Local	Big Lakes Developmental Center Inc	-	1.0	-	1.0
Local	Bourbon County	2.0	-	-	2.0
Local	Burlington Recreation Commission	1.0	-	-	1.0
Local	Butler County	2.0	8.0	-	10.0
Local	C O F Training Services Inc	-	1.0	-	1.0
Local	Central Kansas Mental Health Center	2.0	-	-	2.0
Local	Chase County	1.0	1.0	-	2.0
Local	Chautauqua County	-	1.0	-	1.0
Local	Cherokee County	3.0	-	-	3.0
Local	Cheyenne County	-	1.0	-	1.0
Local	City of Augusta	1.0	-	-	1.0
Local	City of Baldwin City	-	1.0	-	1.0
Local	City of Belleville	3.0	-	-	3.0
Local	City of Bird City	1.0	-	-	1.0
Local	City of Bonner Springs	1.0	-	-	1.0
Local	City of Bucklin	1.0	-	-	1.0
Local	City of Canton	-	1.0	-	1.0
Local	City of Chanute	2.0	-	-	2.0
Local	City of Chapman	-	1.0	-	1.0
Local	City of Chetopa	1.0	-	-	1.0
Local	City of Claflin	1.0	-	-	1.0
Local	City of Clay Center	1.0	1.0	-	2.0
Local	City of Colby	1.0	-	-	1.0
Local	City of Columbus	-	1.0	-	1.0
Local	City of Council Grove	-	1.0	-	1.0
Local	City of Cunningham	-	1.0	-	1.0
Local	City of Delphos	2.0	-	-	2.0
Local	City of Derby	-	1.0	-	1.0
Local	City of Dodge City	1.0	2.0	-	3.0
Local	City of Edgerton	-	2.0	-	2.0
Local	City of El Dorado	-	1.0	-	1.0
Local	City of Elkhart	1.0	-	-	1.0
Local	City of Ellinwood	2.0	-	-	2.0
Local	City of Ellsworth	-	1.0	-	1.0
Local	City of Emporia	2.0	-	-	2.0
Local	City of Erie	2.0	-	-	2.0
Local	City of Eudora	1.0	2.0	-	3.0
Local	City of Fredonia	-	1.0	-	1.0
Local	City of Gas	1.0	-	-	1.0
Local	City of Greensburg	-	1.0	-	1.0
Local	City of Haven	1.0	-	-	1.0

^{*}Includes retirees reported as re-employed but with no reported compensation in Calendar Year 2011



	_011110	Same	Different	Licensed	Total Working
Group	Agency	Employer	Employer	State Nurse	After Retirement
Local	City of Hays	-	1.0	-	1.0
Local	City of Herington	2.0	-	-	2.0
Local	City of Hesston	-	1.0	-	1.0
Local	City of Hill City	1.0	-	-	1.0
Local	City of Horton	-	1.0	-	1.0
Local	City of Howard	1.0	-	-	1.0
Local	City of Humboldt	1.0	-	-	1.0
Local	City of Hutchinson	-	1.0	-	1.0
Local	City of Independence	1.0	-	-	1.0
Local	City of Iola	2.0	-	-	2.0
Local	City of Johnson City	1.0			1.0
Local	City of Johnson City	1.0	- 1.0	-	1.0
Local	City of Junction City	-	1.0	-	1.0
Local	City of Kiowa	- 1.0	1.0	-	1.0
Local	City of La Crosse	1.0	-	-	1.0
Local	City of Lansing	-	1.0	-	1.0
Local	City of Larned	2.0	-	-	2.0
Local	City of Lenexa	-	2.0	-	2.0
Local	City of Lenora	1.0	-	-	1.0
Local	City of Liberal	-	2.0	-	2.0
Local	City of Louisburg	-	1.0	-	1.0
Local	City of Luray	1.0	-	-	1.0
Local	City of Manhattan	1.0	1.0	-	2.0
Local	City of Marion	1.0	1.0	_	2.0
Local	City of McCune	_	1.0	_	1.0
Local	City of McPherson	-	1.0	-	1.0
Local	City of Medicine Lodge	_	1.0	_	1.0
Local	City of Merriam	1.0	_	_	1.0
Local	City of Minneapolis	_	1.0	_	1.0
Local	City of Mission	1.0	_	_	1.0
Local	City of Mission Hills	1.0	-	-	1.0
					- 0
Local	City of Newton	4.0	1.0	-	5.0
Local	City of North Newton	1.0	-	-	1.0
Local	City of Oakley	-	1.0	-	1.0
Local	City of Ogden	-	1.0	-	1.0
Local	City of Olathe	6.0	1.0	-	7.0
Local	City of Ottawa	3.0	-	-	3.0
Local	City of Overbrook	-	1.0	-	1.0
Local	City of Overland Park	4.0	-	-	4.0
Local	City of Oxford	-	1.0	-	1.0
Local	City of Park City	-	1.0	-	1.0
Local	City of Parsons	1.0	-	_	1.0
Local	City of Pawnee Rock	-	1.0	_	1.0
Local	City of Pittsburg	5.0	-	_	5.0
Local	City of Pleasanton	-	1.0	_	1.0
Local	City of Pomona	1.0	-	_	1.0
Local	City of Pretty Prairie	1.0	_		1.0
Local	City of Freity France City of Sabetha	1.0	-	_	1.0
Local	City of Salina	1.0	_	_	1.0
Local	City of Sharon Springs	1.0	<u>-</u>	<u>-</u>	1.0
Local	City of Shawnee	-	1.0	-	1.0
Locai	City of bilawrice	-	1.0	-	1.0

^{*}Includes retirees reported as re-employed but with no reported compensation in Calendar Year 2011

5/8/2013 2 of 8

	2011 1101	Same	Different	Licensed	Total Working
Group	Agency	Employer	Employer	State Nurse	After Retirement
Local	City of South Hutchinson	1.0	-		1.0
Local	City of Spearville	1.0	-	-	1.0
Local	City of St John	-	1.0	_	1.0
Local	City of Stockton	1.0	-	_	1.0
Local	City of Tonganoxie	-	1.0	_	1.0
Local	City of Topeka	7.0	1.0	_	8.0
Local	City of Towanda	1.0	1.0	-	2.0
Local	City of Troy	1.0	-	_	1.0
Local	City of Udall	-	1.0	_	1.0
Local	City of Victoria	1.0	-	-	1.0
	•				
Local	City of Wakeeney	3.0	-	-	3.0
Local	City of Wellington	-	1.0	-	1.0
Local	City of Winfield	5.0	1.0	-	6.0
Local	Clay County	-	1.0	-	1.0
Local	Clay County Conservation District	1.0	-	-	1.0
Local	Cloud County	3.0	1.0	-	4.0
Local	Coffey County	1.0	1.0	-	2.0
Local	Coffey County Library	1.0	-	-	1.0
Local	Coffeyville Regional Medical Center Inc	13.0	-	-	13.0
Local	Comanche County	1.0	2.0	-	3.0
Local	Comanche County Hospital	1.0	_		1.0
Local	Cottonwood Inc	1.0	1.0	_	2.0
Local	Cowley County	2.0	1.0	_	3.0
Local	Crawford County	7.0	3.0	_	10.0
Local	Decatur County	5.0	-	_	5.0
Local	Developmental Services of NW Kansas Inc	4.0	3.0	_	7.0
Local	Disability Planning Organization of Kansas Inc	1.0	-	_	1.0
Local	Doniphan County	-	2.0	_	2.0
Local	Dorothy Bramlage Library	_	1.0	_	1.0
Local	Douglas County	5.0	1.0	_	6.0
Locus	2 oughts country	5.0	1.0		0.0
Local	Edwards County	1.0	2.0	-	3.0
Local	Edwards County Hospital	4.0	-	-	4.0
Local	Elk County	1.0	-	-	1.0
Local	Elk County Council on Aging	1.0	1.0	-	2.0
Local	Ellis County	2.0	-	-	2.0
Local	Ellsworth County	1.0	-	-	1.0
Local	Emporia Public Library	-	2.0	-	2.0
Local	Emporia Recreation Commission	1.0	-	-	1.0
Local	Finney County	1.0	3.0	-	4.0
Local	Ford County	1.0	-	-	1.0
Logal	Four County Montal Health Conton Inc	1.0			1.0
Local	Four County Mental Health Center Inc	1.0 5.0	1.0	-	1.0
Local	ž		1.0	-	6.0
Local	, , , , , , , , , , , , , , , , , , ,	2.0	2.0	_	4.0
Local Local	, ,	3.0 2.0		_	3.0
	,		2.0 1.0	-	4.0
Local	3	6.0		-	7.0
Local	Graham County Hospital	3.0	-	-	3.0
Local Local		1.0 1.0	-	-	1.0 1.0
Local	· ·	3.0	-	-	3.0
Local	Gray County	3.0	-	-	3.0

^{*}Includes retirees reported as re-employed but with no reported compensation in Calendar Year 2011

5/8/2013 3 of 8

	2011 1101	Same	Different	Licensed	Total Working
Group	Agency	Employer	Employer	State Nurse	After Retirement
Local	Gray County Extension Service	1.0	-	-	1.0
Local	Greeley County Library	-	1.0	-	1.0
Local	Greenwood County	1.0	1.0	-	2.0
Local	Harper County	6.0	-	-	6.0
Local	Harper Hospital Dist 5	6.0	1.0	-	7.0
Local	Harvey County	2.0	1.0	-	3.0
Local	Haskell County	1.0	-	-	1.0
Local	Haysville Community Library	-	1.0	-	1.0
Local	High Plains Mental Health Center	-	1.0	-	1.0
Local	Hodgeman County	-	1.0	-	1.0
Local	Hospital Dist 1 of Dickinson County	3.0	2.0	-	5.0
Local	Hospital Dist 1 of Rice County	5.0	-	-	5.0
Local	Hutchinson Public Library	-	1.0	-	1.0
Local	Independence Recreation Commission	-	1.0	-	1.0
Local	Iroquois Center for Human Development	4.0	-	-	4.0
Local	Jackson County	2.0	1.0	-	3.0
Local	Jayhawk Area Agency on Aging	1.0	-	-	1.0
Local	Jefferson County	3.0	1.0	-	4.0
Local	Jewell County	1.0	-	-	1.0
Local	Johnson Co Park & Recreation Dist	4.0	-	-	4.0
Local	Johnson County	8.0	7.0	_	15.0
Local	Junction City Public Housing Authority	-	1.0	_	1.0
Local	Kansas Turnpike Authority	5.0	2.0	-	7.0
Local	Kansas Workers Risk Cooperative for Counties	-	1.0	_	1.0
Local	Kearny County	-	1.0	-	1.0
Local	Kingman County	1.0	-	-	1.0
Local	Kinsley Library	1.0	-	-	1.0
Local	Kiowa County	-	2.0	-	2.0
Local	Labette Center for Mental Health Service	-	1.0	-	1.0
Local	Labette County	-	1.0	-	1.0
Local	Lane County	2.0	1.0	_	3.0
Local	Lawrence Housing Authority	-	1.0	_	1.0
Local	Lawrence/Douglas County Health Dept	4.0	_	_	4.0
Local	Leavenworth County	8.0	2.0	_	10.0
Local	Leavenworth Public Library	-	1.0	_	1.0
Local	Lincoln County	1.0	-	-	1.0
Local	Logan County	-	1.0	-	1.0
Local	Logan County Hospital	1.0	_	_	1.0
Local	Lyon County	-	1.0	_	1.0
Local	Manhattan Public Library	-	2.0	-	2.0
Local	Marion County	2.0	1.0	_	3.0
Local	Marion County Rural Water District 4	1.0	-	_	1.0
Local	Marshall County	-	1.0	_	1.0
Local	McPherson County	3.0	-	_	3.0
Local	Meade County	-	1.0	_	1.0
Local	Miami County	1.0	1.0	_	2.0
Local	Mitchell County	2.0	1.0	_	3.0
Local	Montgomery County	4.0	2.0	_	6.0
Local	Morris County	-	1.0	_	1.0
Local	Morton County	_	1.0	_	1.0
			2.0		2.0

^{*}Includes retirees reported as re-employed but with no reported compensation in Calendar Year 2011

5/8/2013 4 of 8

	2011 1101	Same	Different	Licensed	Total Working
Group	Agency	Employer	Employer	State Nurse	After Retirement
Local	NE Kansas Multi County Board of Health	1.0	-	-	1.0
Local	Nemaha County	5.0	1.0	-	6.0
Local	Nemaha County Training Center Inc	1.0	1.0	-	2.0
Local	Neosho County	-	2.0	-	2.0
Local	Ness County	2.0	1.0	-	3.0
Local	Newman Regional Health Center	10.0	1.0	-	11.0
Local	North Central Regional Planning Commission	2.0	-	-	2.0
Local	Norton County Hospital	5.0	-	-	5.0
Local	O C C K Inc	4.0	1.0	-	5.0
Local	Olathe Public Library	2.0	2.0	-	4.0
	•				
Local	Osage County	2.0	1.0	-	3.0
Local	Osborne Public Library	1.0	-	-	1.0
Local	Ottawa County	-	2.0	-	2.0
Local	Ottawa Library	-	1.0	-	1.0
Local	Overbrook Public Library	1.0	-	-	1.0
Local	Parsons Public Library	-	1.0	-	1.0
Local	Pawnee County	1.0	-	-	1.0
Local	Pawnee Mental Health Services Inc	2.0	4.0	-	6.0
Local	Phillips County	1.0	-	-	1.0
Local	Pottawatomie County	2.0	-	-	2.0
Local	Pottawatomie County Conservation Dist	1.0	-	-	1.0
Local	Pottawatomie Wabaunsee Regional Library	2.0	1.0	-	3.0
Local	Pratt County	1.0	-	-	1.0
Local	Public Wholesale Water Supply 11	1.0	-	-	1.0
Local	Reno County	2.0	4.0	-	6.0
Local	Republic County	4.0	-	-	4.0
Local	Rice County Council on Aging	1.0	2.0	-	3.0
Local	Riley County	2.0	2.0	-	4.0
Local	Riley County Law Enforcement Agency	3.0	-	-	3.0
Local	Riley County/ Manhattan Health Dept	1.0	-	-	1.0
Logal	Pools County		2.0		2.0
Local	Rooks County Rush County	1.0	2.0	-	2.0
Local	3		- 1.0	-	1.0
Local	Rush County Conservation Dist	-	1.0	-	1.0
Local	RWD 6 Crawford Co	1.0	-		1.0
Local	Salina Airport Authority	1.0	-	-	1.0
Local	Saline County	2.0	2.0	-	4.0
Local	Scott County	1.0	-	-	1.0
Local	Scott County Library	1.0	- 1.0	-	1.0
Local	SE Kansas Area Agency on Aging	1.0	1.0	-	2.0
Local	SE Kansas Library System	1.0	-	-	1.0
Local	Sedgwick County	7.0	3.0	_	10.0
Local	•	3.0	1.0	_	4.0
Local	Shawnee County	-	8.0	_	8.0
Local	Sheltered Living Inc	2.0	4.0	_	6.0
Local	Silver Lake Twp Shawnee Co	-	1.0	_	1.0
Local	Smith County	7.0	-	_	7.0
Local	Soldier Twp Shawnee County	1.0	2.0	_	3.0
Local	South Central Kansas Reg Medical Center	2.0	2.0	_	2.0
Local	Southwest Medical Center	4.0	- -	<u>-</u>	4.0
Local	Stafford County	2.0	-	-	2.0
Locai	Surrora County	2.0	-	-	2.0

^{*}Includes retirees reported as re-employed but with no reported compensation in Calendar Year 2011

5/8/2013 5 of 8

	2011 100	лг-к-12 ешр.	•		
		Same	Different	Licensed	Total Working
Group		Employer	Employer	State Nurse	After Retirement
Local	Stafford County Conservation Dist	1.0	-	-	1.0
Local	Stanton County Health Care Facility	_	1.0	_	1.0
Local	Starkey Inc	_	1.0	_	1.0
Local	Stevens County	1.0	-		1.0
	,			_	
Local	Sumner Regional Medical Center	1.0	1.0	-	2.0
Local	The Center for Counseling & Consultation	-	1.0	-	1.0
Local	The Guidance Center	1.0	3.0	-	4.0
Local	The Legacy At Park View	-	1.0	-	1.0
Local	Thomas County Historical Society	3.0	-	-	3.0
Local	Topeka Metropolitan Transit Authority	2.0	1.0	-	3.0
Local	Topeka/Shawnee County Public Library	-	4.0	-	4.0
Local	Towanda Township	1.0	_	_	1.0
Local	Tri-Ko Inc	3.0	1.0	_	4.0
Local	Twin Valley Developmental Services Inc	6.0	-		6.0
				-	
Local	Unified Government of Wyandotte County	4.0	4.0	-	8.0
Local	Unified Greeley County	-	1.0	-	1.0
Local	University of Kansas Hospital Authority	1.0	-	-	1.0
Local	Wabaunsee County	1.0	-	-	1.0
Local	Washington County	4.0	-	-	4.0
Local	Wichita County Library	-	1.0	-	1.0
Local	William Newton Memorial Hospital	5.0	_	_	5.0
Local	Wilson County	1.0			1.0
	,		2.0	-	
Local	Wilson Medical Center	2.0	2.0		4.0
	Subtotal-Local	430.0	231.0	-	661.0
6.11	411 6 4 6 4 6 11	1.0	2.0		1.0
	Allen County Community College	1.0	3.0	-	4.0
	ANW Special Education Coop	6.0	8.0	-	14.0
School	Barton County Community College	3.0	3.0	-	6.0
School	Brown Co Kansas Special Educ Coop	4.0	-	-	4.0
School	Butler County Community College	3.0	8.0	-	11.0
	Cloud County Community College	6.0	3.0	-	9.0
	Coffeyville Community College	9.0	_	_	9.0
	Colby Community College	-	3.0	_	3.0
	Cowley County Community College	1.0	1.0	_	2.0
				-	
School	Dodge City Community College	5.0	2.0	-	7.0
	Doniphan County Education Coop	-	1.0	-	1.0
School	East Central Kansas Coop in Education	-	1.0	-	1.0
School	Educ Serv&Staff Dev Ctr of Cen Kansas	1.0	9.0	-	10.0
School	Flint Hills Technical College	1.0	4.0	-	5.0
	Fort Scott Community College	1.0	2.0	_	3.0
	Garden City Community College	2.0	3.0	_	5.0
	High Plains Educational Coop	3.0	5.0	-	8.0
	Highland Community College	2.0	2.0	-	4.0
	Hutchinson Community College	20.0	2.0	-	22.0
School	Independence Community College	-	5.0	-	5.0
School	Johnson County Community College	65.0	9.0	-	74.0
School	Kansas City Kansas Community College	14.0	12.0	-	26.0
School	Labette Community College	-	1.0	-	1.0
	Marion County Special Education Coop	-	2.0	_	2.0
	NC Kansas Sp Ed Coop Interlocal 636	2.0	3.0	_	5.0
	NE Kansas Education Service Center	2.0	11.0	_	13.0
		2.0		_	
	Neosho County Community College	- 1.0	1.0	-	1.0
	North Central Kansas Technical College	1.0	-	-	1.0
	North West Kansas Technical College	3.0	3.0	-	6.0
School	NW Kansas Education Service Center	4.0	8.0	-	12.0

^{*}Includes retirees reported as re-employed but with no reported compensation in Calendar Year 2011

5/8/2013 6 of 8

		Same	Different	Licensed	Total Working
Group	Agency	Employer	Employer	State Nurse	After Retirement
School	Pratt Community College	3.0	5.0	-	8.0
School	Reno County Education Coop	2.0	7.0	-	9.0
School	Salina Area Technical College	1.0	3.0	-	4.0
School	SC Kansas Special Education Coop	6.0	6.0	-	12.0
School	SE Kansas Education Service Center	9.0	28.0	-	37.0
School	Sedgwick Co Area Educ Serv Coop 618	4.0	18.0	-	22.0
School	Seward County Community College	4.0	5.0	-	9.0
School	Smoky Hill Education Service Center	1.0	3.0	-	4.0
School	South Central Kansas Education Service	-	11.0	-	11.0
School	Southeast Kansas Interlocal 637	5.0	9.0	-	14.0
	Sumner County Education Services	-	3.0	-	3.0
	SW Kansas Coop District 613	7.0	4.0	-	11.0
	SW Plains Regional Service Center	4.0	3.0	-	7.0
	Three Lakes Educational Cooperative	1.0	4.0	-	5.0
	Tri County Special Education Coop	5.0	4.0	-	9.0
School	Wichita Area Technical College		1.0		1.0
	Subtotal-School	211.0	229.0	-	440.0
-					
State	Adjutant General's Office	2.0	2.0	-	4.0
State	Board of Nursing	1.0	-	-	1.0
State	Dept of Administration	2.0	-	-	2.0
State	Dept of Agriculture	1.0	-	-	1.0
State	Dept of Corrections	1.0	-	-	1.0
State	Dept of Health & Environment	15.0	4.0	-	19.0
State	Dept of Labor	16.0	-	-	16.0
State	Dept of Revenue	12.0	1.0	-	13.0
State	Dept of Social and Rehabilitation Services	31.0	3.0	-	34.0
State	Dept of Transportation	16.0	1.0	-	17.0
G	District Co. 1				1.0
State	Division of Post Audit	1.0	-	-	1.0
State	El Dorado Correctional Facility	3.0	-	-	3.0
State	Ellsworth Correctional Facility	3.0	-	-	3.0
State	Emporia State University	1.0	-	-	1.0
State	Governmental Ethics Commission	1.0	1.0	-	2.0
State	Health Care Stabilization Fund	1.0	-	-	1.0
State	Hutchinson Correctional Facility	3.0	2.0	-	5.0
State	Insurance Dept	3.0	-	-	3.0
State	Judicial Branch	6.0	8.0	-	14.0
State	Judicial Council	-	1.0	-	1.0
State	Kansas Board of Regents	1.0	-	-	1.0
State	Kansas Bureau of Investigation	3.0	-	-	3.0
State	Kansas Comm on Veterans Affairs	4.0	1.0	-	5.0
State	Kansas Corporation Commission	5.0	_	-	5.0
State	Kansas Dept of Wildlife and Parks	23.0	-	-	23.0
State	Kansas Dept on Aging	6.0	-	-	6.0
State	Kansas Health Policy Authority	12.0	-	-	12.0
State	Kansas Highway Patrol	3.0	1.0	-	4.0
State	Kansas Historical Society	11.0	4.0	-	15.0
State	Kansas Juvenile Correctional Complex	-	1.0	-	1.0
	-				

^{*}Includes retirees reported as re-employed but with no reported compensation in Calendar Year 2011

5/8/2013 7 of 8

Working After Retirement Participants* 2011 Non-K-12 Employers Same Different Lie

		Same	Different	Licensed	Total Working
Group	Agency	Employer	Employer	State Nurse	After Retirement
State	Kansas Lottery	3.0	-	-	3.0
State	Kansas Neurological Institute	3.0	-	-	3.0
State	Kansas Public Employees Ret Sys	3.0	-	-	3.0
State	Kansas Racing Commission	3.0	-	-	3.0
State	Kansas School for the Deaf	5.0	-	-	5.0
State	Kansas State Board of Pharmacy	1.0	-	-	1.0
State	Kansas State Dept of Education	4.0	7.0	-	11.0
State	Kansas State University	13.0	-	-	13.0
State	Lansing Correctional Facility	9.0	2.0	-	11.0
State	Larned Correctional Mental Health Facility	1.0	-	-	1.0
State	Larned Juvenile Correctional Facility	1.0	-	-	1.0
State	Larned State Hospital	16.0	3.0	4.0	23.0
State	Legislative Administrative Services	2.0	5.0	-	7.0
State	Legislative Coord Council	1.0	-	-	1.0
State	Legislative Research Dept	1.0	-	-	1.0
State	Norton Correctional Facility	1.0	-	-	1.0
State	Office of Secretary of State	1.0	1.0	-	2.0
State	Office of the Attorney General	1.0	-	-	1.0
State	Osawatomie State Hospital	7.0	-	5.0	12.0
State	Parsons State Hospital & Training Center	1.0	-	6.0	7.0
State	Rainbow Mental Health Facility	-	-	2.0	2.0
State	School for the Blind	4.0	-	-	4.0
State	Staff Benefits University of Kansas	11.0	-	-	11.0
State	State Board of Cosmetology	2.0	-	-	2.0
State	State Board of Indigents' Defense	2.0	-	-	2.0
State	State Conservation Commission	1.0	-	-	1.0
State	State Dept of Credit Unions	2.0	-	-	2.0
State	Topeka Correctional Facility	1.0	-	-	1.0
State	University of Kansas Medical Center	4.0	-	-	4.0
State	Wichita State University	4.0	-	-	4.0
State	Winfield Correctional Facility	1.0		<u>-</u>	1.0
	Subtotal-State	296.0	48.0	17.0	361.0
	GRAND TOTAL	937.0	508.0	17.0	1,462.0

^{*}Includes retirees reported as re-employed but with no reported compensation in Calendar Year 2011

5/8/2013 8 of 8