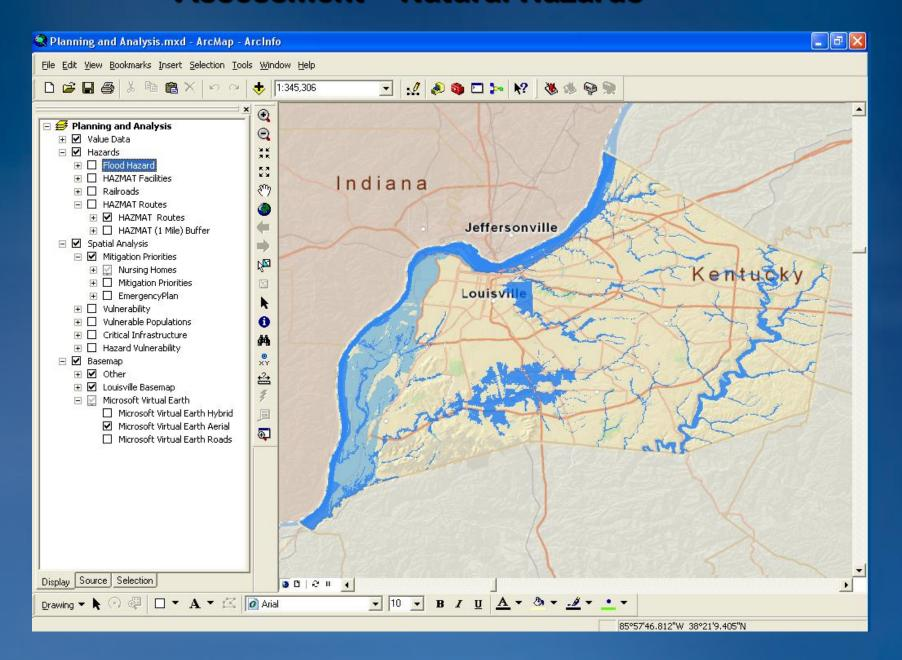
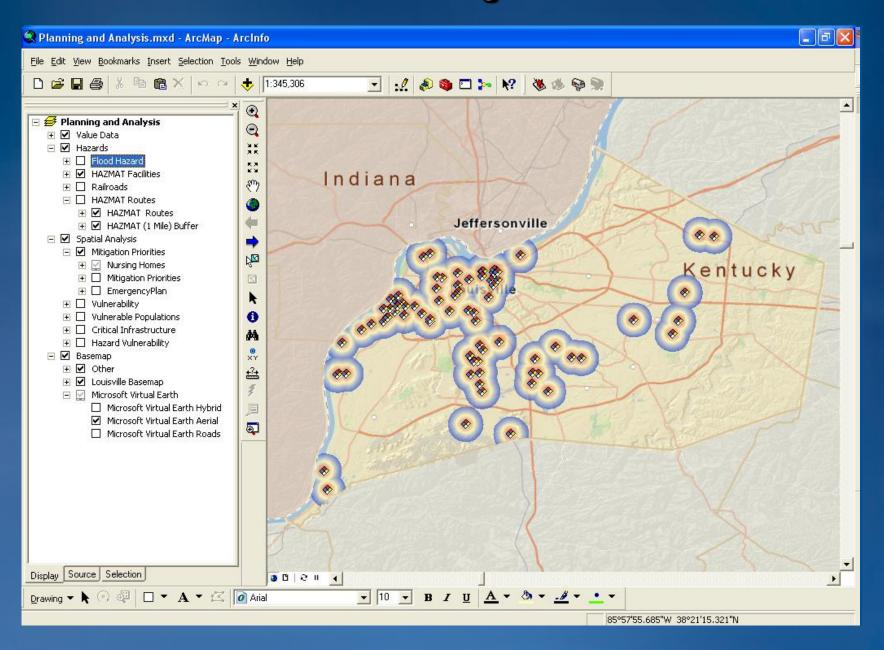
GIS for Emergency Management

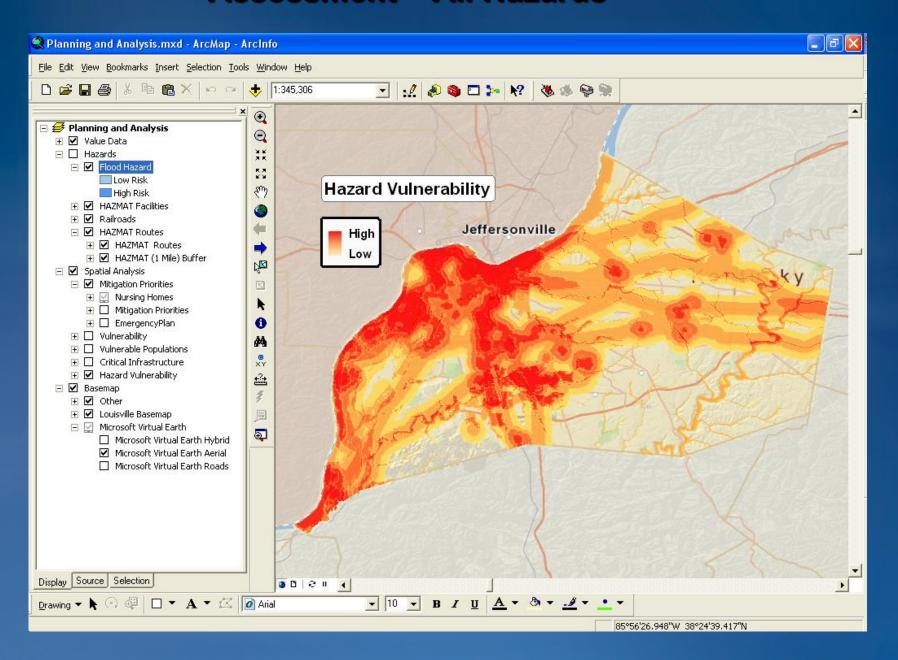
Assessment – Natural Hazards



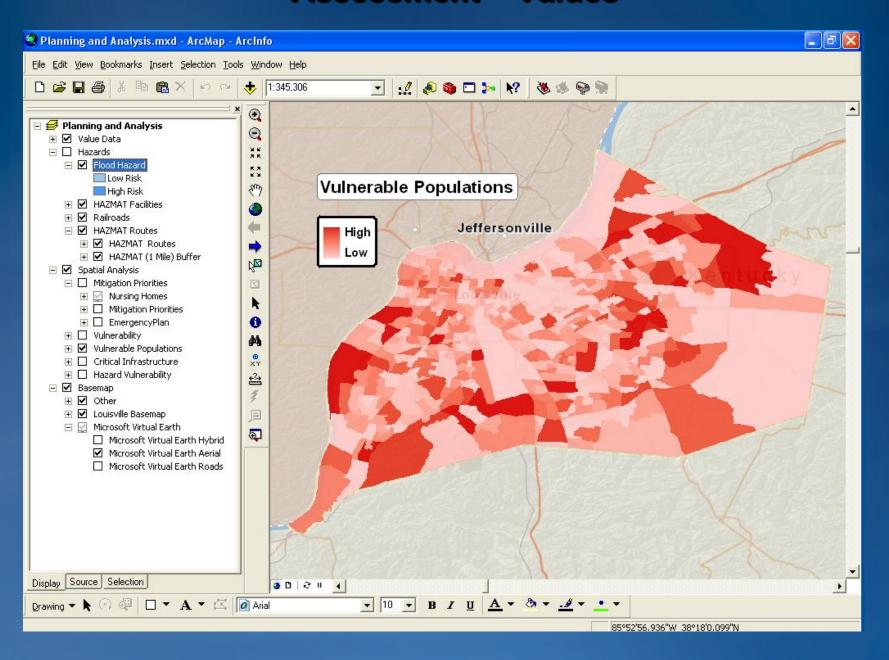
Assessment – Technological Hazards



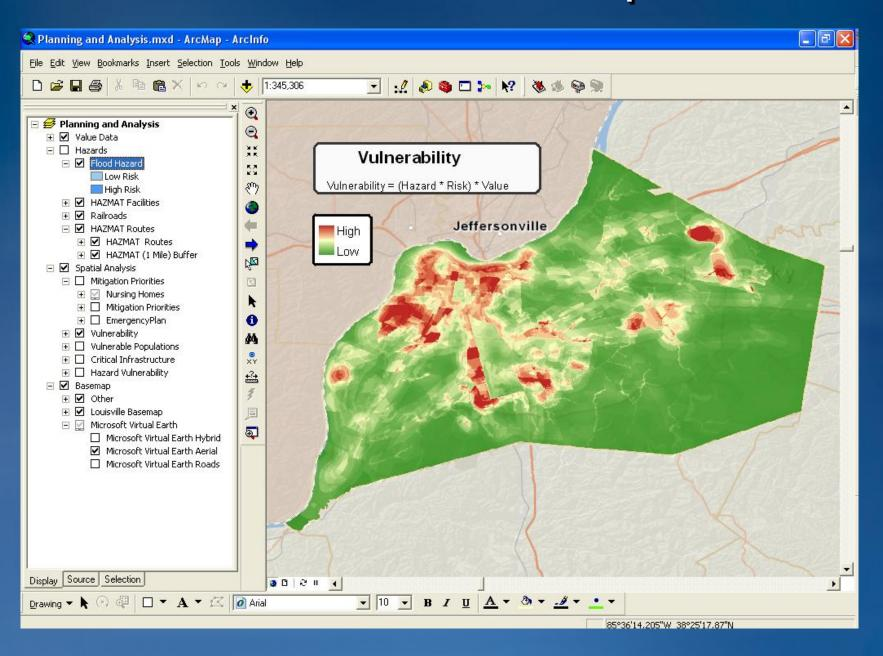
Assessment – All Hazards



Assessment – Values



Assessment – Overall Value Exposure



Prioritizing Mitigation and Response

